



HerO - Heritage as **O**pportunity

Sustainable Management Strategies for Vital Historic Urban Landscapes

Baseline Study









Written by: Nils Scheffler scheffler@urbanexpert.net

Lead Expert of the Urbact II network HerO

September 2008

Baseline Study: Table of Contents



Table of Contents

Ta	ble of Contents	1
1	Introduction	2
2	EU State-of-the-Art	5
	2.1 Lessons learnt and outcomes of other EU funded projects in the field of urban cu	
	2.2 Added value of preserving and developing historic urban landscapes	
3	Status-quo of the Partner Towns	15
	3.1 Brief description of the historic urban landscapes	15
	3.2 Key problems, challenges and thematic focuses	26
	3.3 Overview about experiences and good-practice examples	41
4	Summary and Synthesis	54
Ar	nnex	59
	Annex 1: 1. Questionnaire	59
	Annex 2: 2. Questionnaire	63
	Annex 3: City visit program (blueprint)	67
	Annex 4: 10 key messages for handling the built-cultural heritage in small and mediun sized historic towns for the urban rehabilitation and ecological revitalisation	
	Annex 5: Model for an integrated and implementation-oriented revitalisation process	70
	Annex 7: Resolutions and Declaration about the development of historic urban areas.	87
	Resolution 98 (2000) on historic towns in Europe	ns.90 Itural
Та	bles	
Та	ble 1: Population, size and historic urban landscapes of the partner towns	25
Та	ble 2: Key problems, challenges and thematic focuses of the partners	40
ıa	ble 3: Experiences and good-practice examples of the partners	53

Abbreviations

HerO	Heritage as Opportunity
LAP	URBACT Local Action Plan
LSG	URBACT Local Support Group
PPP	Public-Private Partnership
SMF	Small and medium sized enterprise

Small and medium sized enterprises

WHS World Heritage Site



Background

Diversity of towns

cultural heritage

belonging to the unique

European and world

1 Introduction

Background

Europe is characterised by a diversity of small, medium and large-sized towns whose historic urban landscapes belong to the unique European and world cultural heritage. They constitute an integral part of European history, identity and regional diversity. Their historic urban landscapes are not only an accumulation of significant monuments. They are a living organism and vital living space for its inhabitants, visitors, tourists and entrepreneurs, being significant economic, cultural and social centres for a dynamic and sustainable Europe.

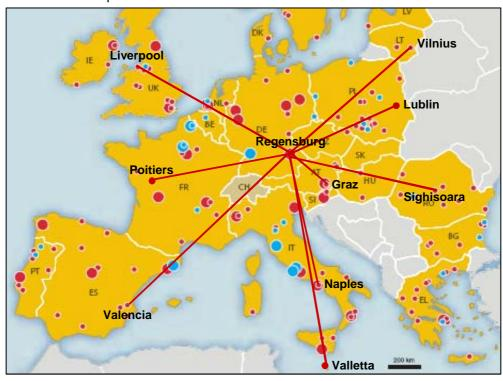
They are posed by major challenges threatening the cultural heritage or resulting in economic stagnancy

Rapidly changing social, economic and ecologic conditions (e.g. fast-growing economic competition and accompanying development pressure, climate change, demographic change, etc.) pose a **major challenge** to these historic areas. The imbalance of progress and preservation of the historic urban fabric often results in either economic stagnancy or the loss of the unique cultural heritage and with it the loss of identity. Its preservation and further development can not anymore be managed by traditional, uncoordinated mono-sectoral policies. There is the strong need for integrated sustainable urban development policies and management strategies which link the preservation of the cultural heritage with the socio-economic development of the historic urban landscape (cultural heritage as cross-sectional task). Thus, using the (built-)cultural heritage as asset to maintain and to strengthen the attractiveness and competitiveness of these historic towns in support of Europe's future competitiveness, sustainability and identity, highly contributing to the Lisbon and Gothenburg goals.

Need for integrated sustainable urban development policies and management strategies

In the URBACT II network HerO 10 towns, featuring unique historic urban landscapes, from 10 European countries have come together to face this challenge. Their **main objective** is to develop and implement *integrated* cultural heritage management systems as innovative tool to balance and coordinate the different demands and interests on historic urban landscapes to support a sustainable, future-oriented urban development, which combines the preservation of the historic urban landscape with the socioeconomic development.

Network objective:
To develop and implement
 integrated cultural
 heritage management
 systems





Objective Objective

The baseline study and its elaboration have the function to

1. give an overview about the current situation in the partner towns concerning their

Overview about the current situation in the partner towns

- main problems and challenges,
- existing experiences and good-practices to deal with the challenges,
- thematic focus on local level within the network's topic

to facilitate the cooperation and exchange of experience: Knowing who faces similar problems and challenges; who is dealing with similar issues; who is experienced within which topic and might has solutions.

Animation and support of the set up of the URBACT Local Support Groups

 animate and support the partners to set up their URBACT Local Support Group (LSG) in which the local key stakeholders are involved in order to elaborate an integrated and coordinated URBACT Local Action Plan (LAP) which corresponds to the needs and demands of the stakeholders, facilitating its implementation.

Exploring the partners' local needs and their expectations towards the cooperation in the network

explore the partners' local needs and their expectations towards the cooperation in the network in order to define the common objective of the network and the concrete themes the partners want to tackle and exchange their experience, in preparation of the network working program.

Methods and Structure

For the elaboration of the baseline study following methods have been applied:

Methods

Questionnaires

City visits

Workshops

- Questionnaires to gain an overview about the partners' current situation and needs. These were individually discussed with each partner after they had been filled out (s. Annex 1 und Annex 2);
- City visits to see "physically" the concerned area and its cultural heritage and to talk with further local stakeholders in order to get a better understanding of the partner towns' situation, needs and challenges (s. Annex 3);
- Workshops, at which all partners participated, to discuss and agree on the main network objective, the concrete themes for the exchange and learning activities and the network working program.

To reach the objective of the baseline study, it is structured as follows:

Structure

Chapter 2 gives, from a selection of EU funded projects about urban cultural heritage, a brief presentation on their lessons learnt and recommendations in order that the network can build up on these experiences. Further the added value of preserving and developing historic urban landscapes is presented.

Chapter 2: Lessons learned from other EU funded projects; added value of historic urban landscapes

Chapter 3 presents the results of the analysis of the status-quo in the partner towns concerning the HerO topic. The analysis focuses on the current situation in the partner towns, their key problems and challenges, the existing experiences and good-practice examples and the specific thematic focuses within their local activities.

Chapter 3: Analysis of the status-quo in the partner towns

Chapter 4 summarises the results of chapter 2 and 3, drawing out the common network objective and the common themes for the exchange and learning activities, in preparation of the network working program.

Chapter 4:
Drawing out the common
network objective and
the common themes



Acknowledgment

I would like to thank all HerO partners for their friendly support during the elaboration of the baseline study, in particular for filling out the questionnaires and hosting me so warmly during the city visits. Without your help it would have been impossible to compile this baseline study within 30 working days.

I look forward to our common cooperation within the next 2 $\frac{1}{2}$ years and I hope the baseline study will be a useful document for you to gain an overview about the situation of the other partners and what you have in common, thus facilitating the cooperation within the network.





2 EU State-of-the-Art

In the <u>Green Paper on Urban Environment</u> of the European Commission (June 1990, p. 46f) it is stated that 'the historical centres of European cities, while they remain intact, represent an important link the city's past culture and heritage. In a world increasingly dominated by global styles of architecture and building technology, historic centres provide a unique sense of place which differentiates them one from another".

This has been the only official EU reference (policy) which could be identified concerning historic urban areas. It can be said that no current EU policy directly targeting at the preservation and development of historic urban areas exist. Nevertheless, the issues of an integrated urban revitalisation and sustainable urban development, focal points of EU urban policies, are mayor issues of historic urban areas, too. Still missing is a "statement" (policy) which reflects the special demands and situation of historic urban landscapes, which could give guidance to the member states and its regions in support of preserving and further developing such unique areas.

But there had been several EU funded projects which have tackled the topic of "urban cultural heritage" (in the widest sense). From a selection, their lessons learnt and outcomes are presented in order that the HerO network can build up on these experiences.

EU State-of-the-Art

No current EU policy directly targeting at further development of historic urban landscapes

Existence of several EU funded projects about urban cultural heritage

2.1 Lessons learnt and outcomes of other EU funded projects in the field of urban cultural heritage

Hist.Urban

<u>Hist.Urban's</u> (INTERREG IIIB) main objective has been to strengthen small and medium-sized historic towns to be attractive and competitive centres, using the built-cultural heritage as asset for an integrated, sustainable urban development.

8 main fields of action were identified, which determine the revitalisation activities in the historic towns of Hist.Urban:

- 1. Diversity of function and use: The specific qualities of architectural and spatial structures of historic towns complexity, diversity and high densities are ideal preconditions for the strengthening or the reconstructing of a mixture of sound and balanced uses and functions in urban city centres. This functional diversity should be supported by the revitalisation of traditional activities of the urban centre, as well as by strengthening new sectors towards a vital mixture of retail and services, habitation, crafts, communication, education and academic life, recreation and culture, gastronomy, accommodation and tourism.
- 2. Promoting economic development: Within an integrated urban development approach the main challenge for historic towns is to develop new, sustainable approaches to economic development by using the specific existing development potentials of the given territory for creating new market opportunities, generating wealth, jobs and income, with positive benefits not only for the local economy, but also for social inclusion, urban environment as well as the urban form. In the course of this it is important to identify and mobilise the diverse economic opportunities, especially from the existing development potentials of the built-cultural heritage which is also of growing importance as a soft location factor.

Lessons learnt from EU funded projects

Hist.Urban

8 main fields of action for revitalisation of historic towns

Diversity of function and use

Promoting economic development



- 3. Sustainable cultural tourism environment: Cultural tourism is an important segment of the tourism industry and a key factor for the success of many European towns and regions in the experience economy. Therefore ever more towns with interesting historic and cultural features seek to develop their potential for such tourism. So innovativeness of historic towns is required in exploiting favourable aspects of cultural tourism as well as preventing possible negative impacts of tourism development. All this makes a proactive tourism management by regional and local authorities and site managers a necessity for creating a sustainable cultural tourism environment in historic towns.
- 4. Activation of private funding: As extensive processes of valorisation, which require substantial capital expenditure, revitalisation processes have to rely on private investments, especially on a large number of small and medium-sized projects by "ordinary" house owners and private users. By motivating and creating favourable investment conditions for these owners, they can be won for joining the process of revitalisation as private investors. What is therefore needed are knock-on effects especially for small and medium-sized private capital to invest money in the context of integrated approaches.
- 5. Preserving and carefully adapting urban architectural and cultural heritage: Historic cities with their building stock and urban structures represent overall level ensembles which need to be protected. Therefore, renovation and redevelopment concepts require a very sensitive handling of the relevant buildings. Depending on their material and immaterial qualities, as well as on present demands, very different creative approaches can be realised here. They can include strict scientific conservation or restoration, sensitive repairing and adaptation as well as contrasting additions. Together with the monuments' offices individual solutions for every single building have to be found in the sense of equilibrium between conservation and development.
- 6. Take care of public spaces: The variety of public spaces is an essential part of the characteristic potential of European cities, as opposed to other forms of today's settlements. They are particularly significant for the political and economic dimension of the city but also for communication, meetings and events in the present. Public spaces are carriers of a vital urban culture and its changing lifestyles. Concerns about the appearance of public spaces as well as concrete activities for their improvement have a long tradition and should also be of high priority in contemporary revitalisation concepts.
- 7. Ensuring planning culture and process control: Today planning culture and process supervision in the historic cities of Europe are marked by a diversity of differentiating planning and supervision practices. Under the impression of the current structural change but also as a result of demands on sustainability, ever more new approaches are tested which focus on integrated revitalisation processes and operate with qualified processes of planning and supervision. The design of historic cities as complex, multi-functional organisms is especially dependant on the inclusion of all stakeholders and users as well as on the participation and information of the public.
- 8. Activation and participation of civil society: The revitalisation of historic towns presupposes inclusive local civil societies that are aware of and able to tolerate each other needs and interests and are capable of reaching consensus. In order that revitalisation may not be a planning decision of policy-makers only and in keeping with the spirit of the EU-Leipzig Charter especially the demands of residents have to be integrated. The most important result of participation is the promotion of active citizenship, fostering the "social capital" of historic towns.

Hist.Urban

Main fields of action for revitalisation of historic towns

Sustainable cultural tourism environment

Activation of private funding

Preserving and carefully adapting urban architectural and cultural heritage

Take care of public spaces

Ensuring planning culture and process control

Activation and participation of civil society

Baseline Study: EU State-of-the-Art



These fields of action were summed up to three topics which represent the most relevant aspects to keep in mind in the course of integrated revitalisation processes of historic towns:

Hist.Urban

Main topics in the course of integrated revitalisation process

Integrated revitalisation emphasises the development of vital town centres attractive to live, work, invest and spend time in for all actors, population groups and generations

Therefore, it is necessary:

- to recognise the needs of all the different user-groups and to involve them in the process of revitalisation,
- to encourage the diversity of land-use,
- to focus on the city's cultural values as its greatest asset for culture tourism.
- to also foster the "social capital" of the historic city helping to create a specific "welcome-atmosphere",
- to cooperate as regional clusters of culture tourism.

Integrated revitalisation emphasises development of vital town centres attractive to live, work, invest and spend time in for all actors, population groups and generations

Integrated revitalisation combines the protection of our built-cultural heritage with the requirements of our changing society and economy

Therefore, it is necessary:

- to preserve the authentic stock of buildings as limited resource and to make it become a development factor for the city,
- to maintain and to optimize the historic city's positive effects on an ecologically sustainable urban development,
- to also integrate new buildings with a sensitive quality of modern architecture,
- to make public key-investments into revalorising public spaces, streets and places,
- to set up compulsory rules for a city-specific design of necessary advertisements.

Integrated revitalisation combines protection of built-cultural heritage with requirements of changing society and economy

Integrated revitalisation is based on a continuous, process-oriented and integrated development approach

Integrated revitalisation is based on a continuous, process-oriented and integrated development approach

Therefore, it is necessary:

- to increase the motivation and integration of relevant stakeholders to participate in the revitalisation process and to communicate the process to the public through different "channels", starting with raising the awareness about the value up to the involvement in the decision-making process.
- to establish structures for cooperation and overall steering, joining forces at all levels to secure a successful implementation and preservation of the built-cultural heritage in support of a sustainable urban development,
- to link the expertise of the respective administrative units as well as of external experts,
- to develop one main vision as a basis for the public acceptance,
- to achieve a monitoring of the implementation and an evaluation of the process,
- to share the financial burden of the revitalisation process between the public and private actors.



In this respect Hist.Urban has shown that historic small- and medium-sized towns require integrated policies of urban development which are able to promote economical, social and ecologically sustainable cities. Therefore, the political commitment to the revitalisation of historic city centres and consequently to an integrated urban development policy is indispensable. Of special importance in this process is the mobilisation and activation of the property owners and their resources for the integrated revitalisation process.

There had been **further interesting outcomes**, which are presented in the annex.

Further interesting outcomes in the annex.

- 10 key messages reflecting the demands and requirements for handling the built-cultural heritage in small and medium-sized historic towns for the urban rehabilitation and ecological revitalisation (Annex 4);
- Schematic process flow for an integrated and implementation-oriented revitalisation process consisting of a sequence of 12 steps in a continuous improvement process with explanatory comments for each step: "What can/has to be done" and "On what has to be paid attention to", naming the main obstacles and (pre-)conditions for a successful integrated revitalisation (Annex 5);
- Clarification of the preconditions to be able to implement the economic opportunities from the development potentials of the built-cultural heritage (Annex 6).

<u>INHERIT</u> <u>INHERIT</u>

The key aim of the <u>INHERIT project</u> (INTERREG IIIC) had been to understand the underlying processes that underpin successful heritage led regeneration. The lessons and success indicators identified had been ('Guide to successful urban regeneration through investing in heritage'):

Guidelines to successful urban regeneration

Think and Act Strategically

- 1. Value investing in heritage as a driver of urban regeneration, a catalyst for positive change and key contributor to sustainability
- 2. Understand 'identity of place' and integrate heritage into corporate strategy, policy development and delivery mechanisms
- Recognise the importance of (strong civic) leadership, developing a clear overall vision and a holistic approach with appropriate governance and organisational structures (that inspires people and encourages them to get involved)
- 4. Ensure specialist skills and capacity are available to meet the needs of heritage led regeneration and facilitate training where necessary
- 5. Link benefits with the 'Lisbon' and 'Goteborg' agendas economic growth, job creation and sustainability
- 6. Monitor results and quantify environmental, social and economic benefits by setting appropriate targets and measuring achievements

Focus on Identity and Diversity

Understand the history and culture of the city, the people and the spaces to be regenerated - it is the unique culture which gives the city and its people identity and a sense of belonging. This sense of identity should be included in visual landscapes, streets, spaces, buildings. Ensure that what is valued by people in their memories and experiences are kept.

Think and Act Strategically

Focus on Identity and Diversity



1. Prepare heritage 'audit' to understand context and define character and identity

INHERIT

2. Recognise the contribution that 'common heritage' can make to character not only assets of national or international importance

Guidelines to successful urban regeneration

- 3. Understand the social value of 'identity' to local people and its appeal to visitors
- Invest in Regeneration

 especially the
 Public Realm
- Encourage 'diversity' as means of achieving a mix of uses, spreading activities and adding vitality and ensure new uses for old buildings are sustainable
- Work in

Partnership

- 5. Explore different cultural approaches that relate to people as well as buildings, including recent events, as focus for cultural tourism
- Value 'quality' in terms of design and materials and welcome good contemporary design – which respect local culture and traditional skills of the area. Furthermore design should incorporate the latest energy efficiency standards.
- 7. Realise the potential of new technology in repairing and adapting old buildings and in interpreting and communicating the value of heritage making heritage more accessible

Invest in Regeneration - especially the Public Realm

- Use public sector investment as a catalyst for wider regeneration especially in the 'public realm' where improvements create confidence in an area and trigger further investment
- Recognise benefits of overall spatial and transport plan that balances accessibility with enhanced space for pedestrians, cyclists and the reduction of pollution
- 3. Value 'quality' in design and improve surfaces using natural and other quality materials, enhance lighting, signage and interpretation and consider modernising infrastructure as part of overall plan
- 4. Realise opportunities for enlivening public spaces by planning creative cultural events and including public art as a way of adding vibrancy to an area and contributing to its identity
- 5. Recognise the value of safe, attractive and well planned public spaces in attracting visitors, encouraging community interaction and contributing to local perceptions of 'quality of life'

Work in Partnership

- 1. Recognise the leadership role of local authorities in valuing the respective roles of the public, private and community sectors and in promoting inclusive governance and organisational arrangements
- 2. Encourage community and stakeholder 'champions' to promote the benefits of investing in heritage through 'ownership' of schemes (e.g. by fully recording and closely following and displaying publicly the progress of the regenerated space and its buildings)
- Promote public partnerships at the European, National and Regional levels as well as locally to maximise investment in heritage (e.g. by adequate and easily accessible funds and understandable regulatory framework)



- 4. Welcome private sector investment, aim to develop innovative public private partnerships and consider new joint approaches to funding, managing risk and delivering public benefit
- 5. Understand and recognise the value of community engagement in building people's sense of 'identity', 'ownership' and 'pride of place'
- 6. Ensure early and meaningful engagement of the community and key stakeholders (ensuring that options can be discussed and designs modified at an early stage) and develop mechanisms that inform, receive views and facilitate participation in decision making

<u>Chorus</u>

CHORUS's (URBACT I) ambition had been

- to exchange knowledge and experiences resulting from PPU and URBAN programmes dealing with social and cultural problematic linked to cultural heritage enhancement,
- to bring out common long lasting development strategies,
- to create an observation of politics of cultural heritage permanent think tank.

Training as a core issue of development

Conclusions

Their conclusions were:

 Historic heritage plays an increasingly important role in our cultures. It reflects our identities, it fashions the landscapes of the ancient centres of our cities. Difficult balance between protection, development and regeneration

Training as a core issue of development: The involvement of professionals from the world of heritage conservation is both a guarantee that appropriate action will be taken in regard to heritage items, and that interesting openings will be there in future for young people to whom a range of academic careers and training opportunities is available.

Need for specific funding for heritage restoration

• The difficult balance between protection, development and regeneration: At the heart of these issues is the central question of the balance between three major dimensions - protection of goods, development through appropriate utilization, and full integration into a global strategy for urban regeneration.

Heritage can play a role in maintaining social ties

• Specific funding for heritage restoration: It is abundantly clear that heritage work requires specific funding for rehabilitation measures; these are always complex and require high level expertise combined with political will. Financial incentives are the guarantee of commitment on the part of private owners - another aspect of citizens' participation without which there can be no successful heritage program.

Heritage can be impetus for economic development

- Heritage and social ties: Participation highlights the problems of involving society as a whole in the actual dynamics of the project. It is also expressed in the cultural approach, the identity-conscious approach, which underlines today all urban regeneration projects and must stand in opposition to the standardization of historic city centres. Field work has shown that heritage can play a role in maintaining social ties and in some cases in restoring social cohesion.
- Heritage and economic development: Heritage can also be the impetus for sustainable economic development; however, this approach has to take place in the framework of a deliberately and specifically constructed project involving the wider territory rather than merely a particular building or neighbourhood.



- Modern architecture as a tool for heritage development: Modern architecture plays a major role in our cities and in some cases has been known to completely renew a city's identity. But it can also be a tool for heritage development paradoxically, only in the context of powerful and uncompromising expression. It can be equally effective through large symbolic gestures and in ordinary daily life.
- Industrial heritage memory and change: a new tool for development: Industrial heritage on the other hand, plays a role in rehabilitation and no longer in the creation of new buildings. Today industrial heritage is fully recognised as an element of heritage in its own right, one that needs to be preserved with the same care as ancient buildings with historic value. The size and flexibility of industrial sites give them special value and make them particularly effective in urban development.

Chorus

Conclusions

Modern architecture as a tool for heritage development

Industrial heritage
– memory and change: a
new tool for development

Culture Network

The objective of the Culture Network (URBACT I) had been:

 to illustrate the importance of culture in regeneration policies and projects by compiling case studies and by sharing the knowledge and experiences of the partner cities,

General recommendations

Culture Network

- to study, describe and diffuse transferable models and approaches,
- to draw conclusions and recommendations to be widely diffused.

The 'Culture Network' has given following recommendations to totally benefit from the potential of cultural activities and creative industries and fulfil their regeneration potential:

General recommendation

- A new European renaissance, with cultural activities and the creative industries playing a central role in the wider development of an innovative, knowledge based economy and the regeneration of disadvantaged neighbourhoods;
- The clear and explicit recognition of this in strategic plans at all levels of public authorities: state, regions, cities;
- The development of a greater dialogue between different cultures, and an understanding of the crucial role of culture as an instrument for social integration and community cohesion;
- The incorporation of cultural and creative industry elements into city regeneration projects;
- The implementation of a cultural urban regeneration policy that tackles social and cultural exclusion and promotes cultural diversity;
- A new orientation for cultural institutions one that is more sensitive to social issues and to cultural diversity. Public financing of culture does require greater attention to social conditions.
- A creative cultural policy based on projects with clear objectives relating to specific areas and environments, and involving people in cultural processes (artists, etc).



Recommendation to Cities

Culture Network

Cities should regard culture as a strategic resource, and establish clear policies for its development that integrates it with a wider strategy for regeneration, linking economic, social and physical objectives. Culture should also be recognised as a resource for addressing the challenge of diversity.

Recommendation to Cities

• Cities should elaborate a long-term vision for culture that engages policy makers, city officials, artists, the voluntary sector and other citizens.

Recommendations to Regional Governments

 The cultural policies of cities should value cultural heritage and creativity in equal measure. Cultural heritage is not only physical buildings, but also includes the diversity of local cultures. Enhancing creativity is strongly linked with arts education.

> Recommendations to National Governments

- A key role for city government is to enable individuals to develop their projects. Partnership with civil society is therefore essential. Cities need long-term funding for cultural projects organised by both professional and non-professional artists.
- cludes a well-balanced distribution of cultural facilities in different parts of the city. Public spaces are needed for citizens to meet and interact.
 The city council's organisational chart and planning documents need to reflect the role of culture in urban development. A direct relationship be-

Cities need good quality infrastructure for culture and creativity. This in-

- reflect the role of culture in urban development. A direct relationship between cities' cultural departments and departments for city planning should be encouraged. Cities should also aim to improve the synergies between their educational and cultural policies.
- Civil society and grass-roots associations need to be involved in the
 process of designing and elaborating new urban spaces and cultural facilities. Participative methodologies can legitimise or improve a project,
 and provide opportunities to strengthen the values that articulate cities
 and communities. There will, however, be a need to manage the interaction between citizens and cultural experts.

Recommendation to Regional Governments

- The regional level should ensure the coherence of local policies, and in particular coherent spatial planning. Regional strategy should recognise the different roles of the regional metropolis and of medium-sized or small cities, and support cultural development in all of them in a way that reflects their different roles.
- The distribution and exchange of information between the parties responsible for the realisation of projects should be promoted through the establishment of a regional information centre.
- Training can be provided for the cultural mediators and elected officials involved in the urban regeneration policies. Particular attention should be paid to the training of intercultural mediators from various cultural communities within the region.

Recommendation to National Governments

- Effective development of urban culture requires closer and more substantial collaboration between the city authority and different departments of the state administration.
- Governments can provide guidance for the elaboration of local cultural strategies based on the needs of the cities. Inter-ministerial programs be-



tween Ministries for Culture and other Ministries should be designed and implemented.

Culture Network

 Municipal borders often no longer reflect modern social, economic and cultural relationships. Ministries for Local/Public Administrations or equivalent should foster inter-municipal cooperation to give political coherence to contemporary cities.

Recommendation to the EU

- Governments should support the training of mediators and of those responsible for developing cultural activities for example, through a diploma recognised at a national level in partnership with universities.
- Internet portals, observatories and laboratories should be created at a national level for a better dissemination of examples, case-studies and good practices.

Recommendation to the EU

- A European cultural strategy should become a part of the wider European strategy for competitiveness, growth and social cohesion. Several DCs, as well as the European cultural civil society, must be involved in its elaboration and implementation.
- The European Cultural Strategy should be based primarily on cities. Evidence shows and it is widely recognised, that the city is the best engine for improved national and European growth and competitiveness when it develops a cultural strategy.
- The EU should begin a dialogue with European cities on the development and implementation of an explicit urban regeneration policy, incorporating cultural strategy and policies, at the European level. This should include a coherent set of principles connected to long term programs and funding schemes. This policy should reflect a shift in core concepts from "urban regeneration" towards "urban development".
- Culture policies and projects should be incorporated into a number of European programs including, but not limited to, the urban programs. Social and educational measures will be required as well.
- The structural funds:
 - Should encourage cities to include culture as a part of their urban strategies, and should promote the mobility of different cultural actors
 from artists to city officers working in the field.
 - Should also create a European learning platform for cities to exchange experiences on each specific type of infrastructure: museums, libraries, cultural centres, etc.
 - Could encourage cities, regions and states to invest in cultural "engines" linked to urban regeneration programs. Some co-funding could be provided in special cases.

Besides EU-funded projects on "urban cultural heritage", several **resolutions**, **charters and declarations** have been adopted the last years targeting directly at the further development of historic urban areas. Some of them are presented in Annex 7.

Resolutions, charters and declarations targeting at historic urban areas to be found in the annex



2.2 Added value of preserving and developing historic urban landscapes

Added Value

There are several benefits of preserving and further developing the historic urban landscapes assets, contributing to the Lisbon and Gothenburg goals.

Preservation of historic urban landscapes contributes to Lisbon and Gothenburg goals

Economic Dimension

Economic dimensions

The revitalisation of historic urban areas with their cultural heritage contributes to the creation of jobs, businesses development and economic growth through

- · work generated for local businesses by the labour intensive repair and renovation of the historic fabric,
- the need for specialist skills training.
- the improved location quality (heritage environment/ infrastructure) for business activities (establishment of new businesses in particular in the cultural, tourism and creative sector) and as location factor for investments.

Social and cultural dimension

- rehabilitated old buildings which provide special places for businesses,
- attracting visitors, tourists and highly-skilled workers through the attractiveness and uniqueness of the place,
- **Environmental dimension**

acting as catalyst for the revitalization of the wider area, attracting local as well as external investment and stimulating the creation of new developments.

Social and Cultural Dimension

Revitalised historic urban areas contribute

- to recuperate patrimonial value,
- to provide a place of distinctiveness to live and work,
- to give local identity, local pride and increased community spirit through the unique character,
- to provide a safe environment,
- to improve the quality of life,
- to learn and know about our history and society,
- to give place to local cultural activities,

thus attracting new and old inhabitants of all generations and social groups.

Environmental Dimension

The maintenance and reuse of the historic fabric, in particular of historic buildings and the historic centre contributes to the efficient handling of natural resources through

- reducing the need/ consumption of new materials (e.g. for construction),
- reducing further land consumption (use of already used areas/ surfaces),
- securing the "city of short ways" (historic urban areas show generally a compact urban structure and are localted in the city centre or nearby, reducing the length of transport ways/ less commuting,
- Attractive historic urban areas contribute to the mitigation of suburbanisation trends (people stay and life in the centre).

Summarizing, well preserved historic urban landscapes contribute strongly to the local and regional competitiveness and attractiveness for inhabitants, businesses and tourists in the global competition, supporting the Lisbon and Gothenburg goals.



3 Status-quo of the Partner Towns

The URBACT network HerO unites 10 towns from different size which feature unique historic urban landscapes and the need to develop and implement *integrated* cultural heritage management systems as innovative tool to balance and coordinate the different demands and interests on historic urban landscapes to support a sustainable, future-oriented urban development, which combines the preservation of the historic urban landscape with the socio-economic development.


3.1 Brief description of the historic urban landscapes

Graz

Graz with a population of around 250,000 is the second-largest city in Austria and the capital of the federal state of Styria. It covers an area of 128 km². The city is situated on the Mur river, in the south east of Austria. Graz's "Old Town" is one of the best-preserved city centres in Central Europe. In 1999, it was added to the UNESCO list of World Cultural Heritage Sites due to the harmonious co-existence of typical buildings from different epochs and in different architectural styles. All this is vividly illustrated by the squares, streets, narrow alleyways, facades, courtyards and particularly in the uniquely preserved roofscape. The WHS site measures 1.8 km², with around 4,450 inhabitants. Being situated in a cultural borderland between Central Europe, Italy and the Balkan States, Graz absorbed various influences from the neighbouring regions and thus received its exceptional townscape. Today the old town consists of over 1,000 buildings, their age ranging from Gothic to Contemporary.

The most important sights in the old town are Schloßberg (site of demolished fortress); Neue Gallerie (Museum of art); Schloßbergbahn (funicular railway up the Schloßberg); Landhaus (a palace in renaissance style); Landeszeughaus (armoury, the largest of its kind in the world); Schauspielhaus (principal theatre); Dom (cathedral, a rare monument of Gothic architecture); Mausoleum of Emperor Ferdinand II (most important building of Mannerism); Rathaus (town hall); Burg (castle complex with Gothic double staircase); Gemaltes Haus ("painted house", completely covered with frescos); Kunsthaus (museum of modern art); Murinsel (artificial island in the Mur).

Further information: http://en.wikipedia.org/wiki/Graz



Historic urban landscapes

Graz

128 km²

250.000 inhabitants

Historic centre with architecture ranging from Gothic to Contemporary

Historic centre: 1.8 km², 4,450 inhabitants)



Liverpool

Liverpool is a city and metropolitan borough of Merseyside, England, along the eastern side of the Mersey Estuary. It was founded as a borough in 1207 and was granted city status in 1880. Liverpool has a population of 436,000, covering an area of 112 km². The historic urban area corresponds to the UNESCO World Heritage site (WHS), covering an area of 1.36 km² with 1,850 inhabitants. Including the buffer zone of the WHS the area measures 7.5 km² with 7,900 inhabitants.

Liverpool contains over 2,500 listed buildings (of which 26 are Grade I listed and 85 are Grade II listed), 10 historic parks and gardens and 4 scheduled Ancient monuments. In 2004, Liverpool's waterfront was declared as UNESCO World Heritage site, reflecting the supreme example of a commercial port of the 18th and 19th centuries. The historic waterfront includes docks and monumental dockside warehouses, the historic commercial centre of shipping offices and smaller inland warehouses and the historic cultural quarter of major civic buildings and monuments, but few historic dwellings. The Buffer Zone includes the city's main retail area, residential areas, mixed city-fringe areas, universities and much redundant former dockland.

The docks are central to Liverpool's history. By the early 19th century, 40% of the world's trade passed through Liverpool's docks, contributing to Liverpool's rise as a major city. Today, many docks have lost their former function. They have been redeveloped or are derelict sites. The best-known dock is Albert Dock: It is the first enclosed non-combustible dock warehouse system in the world and is built in cast iron, brick and stone. Restored in the 1980s, the Albert Dock is the largest collection of Grade I listed buildings in Britain. Part of the old dock complex is now the home to the Merseyside Maritime Museum (an anchor point of the European Route of Industrial Heritage), the International Slavery Museum and the Tate Liverpool. Other relic of the dock system include the Stanley Dock Tobacco Warehouse, which at the time of its construction in 1901, was the world's largest building in terms of area, and is still the world's largest brick-work building. The Pier Head is the most famous image of Liverpool, the location of the "Three Graces", three of Liverpool's most recognisable buildings: The Royal Liver Building, built in the early 1900s and surmounted by two bronze domes with a Liver Bird (the symbol of Liverpool) on each; the Cunard Building, the headquarters of the former Cunard shipping company; the Port of Liverpool Building, the home of the former Mersey Docks and Harbour Board which regulated the city's docks. They were built on the site of the former George's Dock and Manchester Dock. Kings Dock immediately south of the Albert Dock is the site of the Liverpool Echo Arena and BT Convention Centre which officially opened in 2008.

Further information: http://en.wikipedia.org/wiki/Liverpool



Liverpool

112 km²

436,000 inhabitants

Waterfront with historic commercial port including docks, warehouses and major civic buildings and monuments

> Historic urban area: 1.36 km², 1,850 inhabitants




Lublin

Lublin is the biggest city in eastern Poland and the capital of Lublin Voivodeship with a population of 345,000, covering a surface of 148 km². It is Poland's ninth largest city. The first permanent settlements on the Lublin site were established in the early Middle Ages.

Lublin's Old Town, is one of the finest urban complexes of its kind in Poland, most of which has been preserved in its original shape. It covers an area of 0.12 km² with around 3,000 inhabitants, with 98 listed buildings in the fully preserved medieval urban layout adjusted to natural landscape, with visible line of city walls. The newly renovated Lublin Castle boasts an incredible Trinity Chapel of gothic structure and wall-paintings of Byzantine tradition. Between 1578 and 1795 Lublin hosted the Polish Crown Tribunal of an authority of highest court. That fact had an influence on the further development inside and outside of the City walls. The Old Town Hall in the Market Square has been enlarged as a place of the Tribunal with a classic architecture. It is surrounded by much older burgher houses and narrow, cobbled and winding streets and allevs. Important historic buildings are the Dominican Church and Monastery Complex, Grodzka and Cracow Gates and the Trinitarian Tower - one of the most characteristic city landmarks. The Cracow Gate - Lublin's architectural symbol - has for centuries served as the main entrance to the Old Town. Erected in the second half of the 14th century along with fortified walls, it has retained its original Gothic elements, Renaissance superstructure and a Baroque topping.

Along XVI, XVII and XVIII monasteries, small palaces and manors have been located outside the line of the City walls to host people coming to Lublin Tribunal, with urban layout adjusted to this important public role. The Old Town together with the oldest structures surrounding are considered the Monument of Polish History, The same area with wider historic urban context is listed as "regular" historic monument and site and the number of listed buildings and sites within this area is 234. The Trinity Chapel, Dominican Monastery and the Monument of the Polish-Lithuanian Union in the have been enrolled European cultural heritage list (www.mdk2.lublin.pl/SymboleLublina/index.php?a=9).

Further information: http://en.wikipedia.org/wiki/Lublin



Lublin

148 km²

345,000 inhabitants

Old Town with narrow cobbled streets and burgher houses

Historic centre: 0.12 km², 12,000 inhabitants




Naples

Naples is the third largest city in Italy, the capital of the Campania region and the main city of southern Italy. In Naples live 975,000 inhabitants on 117 km². The metropolitan area of Naples is the second most populated in Italy. The city is noted for its rich history, art, culture and gastronomy, playing an important role throughout much of its existence; it is over 2,500 years old. Naples is located halfway between two volcanic areas, the volcano Mount Vesuvius and the Phlegraean Fields, sitting on the coast by the Gulf of Naples.

The historic centre is listed since 1995 as UNESCO World Heritage Site. It covers an area of 7 km² with 300,000 inhabitants. The most prominent forms of architecture in Naples are from the Medieval, Renaissance and Baroque periods. The Greek-Roman road network was preserved until now. A striking feature of Naples is the fact that it has 448 historical churches, making it one of the most Catholic cities in the world.

Further information: http://en.wikipedia.org/wiki/Naples



Naples

148 km²

975,000 inhabitants

Historic centre with architecture from the Medieval, Renaissance and Baroque periods

Historic centre: 7 km², 300,000 inhabitants



Poitiers

42 km²

Poitiers

Poitiers is a town on the Clain River in west central France. It is a commune and the capital of the Vienne department and of the Poitou-Charentes region. Its population is around 89,000 and the town measures 42 km². The town is interesting for the remains of ancient architecture, especially of the Romanesque period. The old town occupies the slopes and summit of a plateau which rises 40 m above the level of the streams by which it is surrounded on three sides. The old town covers an area of 2 km², in which 17,500 people life; 1 of every 3 people in Poitiers is under the age of 30 and 1 of every 4 people in Poitiers is a student. Close to Poitiers is the famous leisure park 'Futuroscope'.

Most important sites are: Notre-Dame-La-Grande Church (11th-12th Century); Saint Peter's Cathedral (12th-13th Century); Saint-John's Baptistery (4th-9th Century); Law courts (12th-14th Century); Saint-Hilaire's Church (World Heritage monument on the pilgrim's road to Santiago de Compostela); Saint-Radegonde's Church (11th-15th Century).


Further information: http://en.wikipedia.org/wiki/Poitiers; www.mairie-poitiers.fr



89,000 inhabitants

Old Town with architecture of the Romanesque period

Historic centre: 2 km², 17,500 inhabitants





Regensburg

Regensburg is a city in Bavaria, Germany, located at the confluence of the Danube and Regen rivers, at the northernmost bend in the Danube. Regensburg is the capital of the Bavarian administrative region 'Upper Palatinate'. Its population is about 145,000, the towns measures 81 km². The first settlements in Regensburg date to the Stone Age. The Celtic name 'Radasbona' was the oldest name given to a settlement near the present city. The large medieval centre of the city with well preserved original basic outline of the 14th century is since 2006 a UNESCO World Heritage Site. It covers an area of 1.83 km² with 15.000 inhabitants and 984 monuments. Public buildings, private residences and the imposing grounds of churches, monasteries and religious foundations contribute to an authentic picture of medieval urban culture and architecture.

The most important cultural heritage sites are: The <u>Dom</u> (Cathedral, very interesting example of pure German Gothic, it counts as the main work of Gothic architecture in Bavaria); the Stone Bridge (built 1135–1146, a highlight of medieval bridge building); the <u>Church of St. James</u> (a Romanesque basilica of the 12th century); the old parish church of <u>St. Ulrich</u> (a good example of the Transition style of the 13th century); the church of <u>Obermünster</u> and the abbey church of <u>St. Emmeram</u> (examples of Romanesque basilica style); the Town Hall (dating in part from the 14th century); <u>St. Emmeram's Abbey</u> (huge castle owned by the Thurn and Taxis family).

Further information: http://en.wikipedia.org/wiki/Regensburg



Regensburg

81 km²

145,000 inhabitants

Medieval Old Town with well preserved original basic outline of the 14th century.

Historic centre: 1.83 km², 15,000 inhabitants



Sighişoara

Sighişoara is a city on the Târnava Mare River in Mureş County, Romania. Located in the historic region Transylvania, The urban area of Sighişoara covers 11 km² with a population of 36,000. During the 12th century, German craftsmen and merchants known as the Transylvanian Saxons were invited to Transylvania by the King of Hungary to settle and defend the frontier of his realm. The chronicler Krauss lists a Saxon settlement in the actual Sighişoara by 1191.

Sighişoara is a testimony to the culture of Transylvanian Saxons through its architectural and urban monuments and an outstanding example of a small fortified and still inhabited town (citadel) in the border region between the Latin-oriented culture of central Europe and the Byzantine-Orthodox culture of south-eastern Europe. The site is listed as UNESCO World Heritage Site since 1999 with authentic medieval architecture and the old town at its entrance. The area covers 0,3 km² with 8,000 inhabitants living in it. The most interesting cultural heritage sites are: The <u>Clock Tower</u> (64m high tower built in 1556); the Covered Staircase (very old stone staircase with a wooden roof along the whole span, leading up to the Church and the cemetery); the church on the hill.

Further information: http://en.wikipedia.org/wiki/Sighisoara



Sighisoara

11 km²

36,000 inhabitants

Well preserved and inhabited fortified citadel with medieval architecture

Historic centre: 0.3 km²; 8,000 inhabitants



Valencia

Valencia is the capital of the Spanish autonomous community of Valencia and its province. It is the third largest city in Spain. The estimated population of the city of Valencia is 800,000, covering an area of 135 km². The city was founded by the Romans in 138 BC on the site of a former Iberian town, by the river Turia.

Valencia's historic centre comprises five districts with a population of 25,500 inhabitants and an area of 1.73 km². The ancient winding streets of the Barrio del Carmen contain buildings dating to Roman and Arabic times. The Cathedral, built between the 13th and 15th century, is primarily of Gothic style but contains elements of Baroque and Romanesque architecture. Beside the Cathedral is the Gothic Basilica of the Virgin (Basílica De La Virgen De Los Desamparados). The 15th century Serrano and Quart towers are part of what was once the wall surrounding the city. UNESCO has recognised the Late Gothic silk exchange (La Lonja de la Seda) as a World Heritage Site. The modernist Central Market (Mercado Central) is one of the largest in Europe. The main railway station Estación Del Norte is built in art deco style.

Outside or attached to the historic centre are further historic districts as i.e. Russafa district, spread over 0.87 km² with a population of 24,900 and with "Ensanche typology" (19th century).

Further information: http://en.wikipedia.org/wiki/Valencia%2C Spain



Valencia

135 km²

800,000 inhabitants

Historic centre with Gothic, Baroque and Romanesque architecture

Historic centre: 1.73 km², 25,500 inhabitants



Valletta

Valletta is the capital city of Malta. The city has a population of 6,300, living on an area of 0.8 km². It is located in the central-eastern portion of the island of Malta. The foundation stone of Valletta was laid by the Order of Saint John on 28 March 1566. It was one of the first cities in Europe built on a grid symmetrical plan.

The Valletta peninsula, which is flanked by the two extensive natural harbours of Marsamxett and the Grand Harbour, is Malta's major port; a cruise-liner terminal has been built recently in the Grand Harbour, along the old sea-wall. Valletta's urban area boasts many buildings from the 16th century and onwards, but most of them were built during the time of the Knights of St. John of Jerusalem. Valletta and its fortifications are in general Baroque in character. However, it has elements of Mannerism and Neo-Classical architecture located in selected areas. The war left major scars on the city. In 1980 the City of Valletta was listed as UNESCO World Heritage Site.

The city contains several buildings of historic importance, amongst which are St John's Co-Cathedral (formerly the Conventual Church of the Knights of Malta); the Auberge de Castille et Leon (formerly the official seat of the Knights of Malta, now the office of the Prime Minister of Malta); the Magisterial Palace (formerly the seat of the Grand Master of the Knights of Malta, now housing the Maltese Parliament and the offices of the President of Malta); the National Museum of Fine Arts (Rococo palace dating back to the late 1570s); the National Museum of Archaeology; the Manoel Theatre (constructed in 1731, one of the oldest working theatres in Europe); the Mediterranean Conference Centre (formerly the Sacra Infermeria, built in 1574, one of Europe's most renowned hospitals during the time of the Knights of Malta); the fortifications themselves (series of bastions, demibastions, ravelins and curtains, approximately 100 metres high).

Further information: http://en.wikipedia.org/wiki/Valletta



Valletta

0.8 km²

6,300 inhabitants

Well Historic town (peninsula) with mainly Baroque character, fed by two natural harbours

Historic centre: 0.8 km²; 6,300 inhabitants



Vilnius

Vilnius is the largest city and the capital of Lithuania, with a population of 554,000, sizing 400 km². It is situated in south-eastern Lithuania at the confluence of the Vilnia and Neris Rivers. The city was first mentioned in written sources in 1323, in letters of Grand Duke Gediminas that were sent to citizens of Western European towns and invited craftsmen, merchants and monks to settle in the capital city. In 1387, the city acquired city's self-government rights.

<u>Vilnius's Old Town</u> is one of the largest in Europe (3.51 km², 20,000 inhabitants). The most valuable historic and cultural sites are concentrated there. The buildings in the old town – there are nearly 1,500 – were built over several centuries, creating a blend of many different architectural styles. Although Vilnius is known as a Baroque city, there are examples of Gothic (e.g. <u>St Anne's Church</u>), Renaissance and other styles. The main sights of the city are <u>Gediminas Castle</u> and <u>Cathedral Square</u>, symbols of the capital. Owing to its uniqueness, the Old Town of Vilnius was inscribed on the UNESCO World Heritage List in 1994. There are more than 40 churches in Vilnius. Vilnius was developed around its <u>Town Hall</u>. The main artery, <u>Pilies Street</u>, links the castle's area and the Town Hall. Other streets meander through the palaces of feudal lords and landlords, churches, shops and craftsmen's workrooms. Narrow, curved streets and intimate courtyards developed in the radial layout of medieval Vilnius.

Further information: http://en.wikipedia.org/wiki/Vilnius



Vilnius

400 km²

554,000 inhabitants

Historic centre in mainly
Baroque style with
examples of Gothic and
Renaissance

Historic centre: 3.51 km²; 20,000 inhabitants



Table 1: Population, size and historic urban landscapes of the partner towns

	Town		Historic area		
Town	Inha- bitants	Size	Inha- bitants	Size	Historic urban landscape
Graz	250,000	128 km²	4,450	1.8 km²	Historic centre with architecture ranging from Gothic to Contemporary
Liverpool	436,000	112 km²	1,850	1.36 km²	Waterfront with historic commercial port including docks, warehouses and major civic buildings and monuments
Lublin	345,000	148 km²	3,000	0.12 km²	Old Town with narrow cobbled streets and burgher houses
Naples	975,000	117 km²	300,000	7 km²	Historic centre with architecture from the Medieval, Renaissance and Baroque periods
Poitiers	89,000	42 km²	17,500	1.96 km²	Old Town with architecture of the Romanesque period
Regensburg	145,000	81 km²	15.000	1.83 km²	Medieval Old Town with well preserved original basic outline of the 14th century.
Sighisoara	36,000	11 km²	8,000	0.3 km²	Well preserved and inhabited fortified citadel with medieval architecture
Valencia	800,000	135 km²	25,500	1.73 km²	Historic centre with Gothic, Baroque and Romanesque architecture
Valletta	6,300	0.8 km²	6,300	0.8 km²	Historic town (peninsula) with mainly Baroque character, fed by two natural harbours
Vilnius	554,000	400 km²	20,000	3.51 km²	Historic centre in mainly Baroque style with examples of Gothic and Renaissance



3.2 Key problems, challenges and thematic focuses

In this sub-chapter the general key problems, challenges and thematic issues the partners want to deal with on local level within the HerO topic are presented. Special focus is taken on the issues "Visual integrity" and "Integrated revitalisation to balance/ adapt the use of the cultural heritage assets to the different stakeholder needs" as they are crucial topics for the preservation and further development of historic urban landscapes to dynamic, attractive and competitive economic, cultural and social centres for inhabitants, visitors, tourists and entrepreneurs to live in, to work in, to shop in and to invest in.

Key problems, challenges and thematic focuses

Crucial topics

"Visual integrity"

"Integrated revitalisation to balance/ adapt the use of the cultural heritage assets to the different stakeholder needs"

Graz

Graz

In Graz exists the conflict between preservation and socio-economic development. On the one hand the historic Old Town has to be preserved (because indirectly it contributes to the location quality of the city for economic, commercial and tourism activities); on the other hand the interests of the economy (entrepreneurs and investors) have to be respected in order to achieve a vital Old Town. The challenge for the city is to preserve the historic ensemble, keeping its unique identity, according to the legal framework, but also to enable certain flexibility for the socio-economic development to keep public life and city functions in the city centre.

Key problems and challenges concerning the "Integrated revitalisation to balance/ adapt the uses/ functions of the historic urban landscape to the different stakeholder needs" are:

- To improve the accessibility and mobility for the inhabitants in the historic centre (often no parking space close to the buildings);
- To keep a good mixture of traditional local stores and chain stores (when a traditional store closes, a chain store moves in because the pay higher rent);
- To ease the adaptation of constructive structures to the needs of commercial activities;
- To improve public and private open space for non-commercial leisure/ free time activities;
- To reduce the disturbance of the inhabitants through events and gastronomy in the historic centre.

Integrated revitalisation/ balancing the needs

Improving (alternative) mobility and accessibility

Supporting/ attracting (local) economy/ balancing traditional and chain stores

Improving public and green space/ recreational facilities

Community involvement/ stimulation of cooperation/ PPP

PPP Improvement of

Improvement of institutional/ management structures

Development/ review of Management Plans for historic urban landscapes

Further Graz is going to focus on following issues:

- Setting up new structures for the management and maintenance of the historic centre;
- Reviewing of the procedures/ instruments of the management plan, applying them in practice;
- Institutionalising the handling of the management plan and master plan;
- Stimulating public-private partnership for the revitalisation process/ projects through business and housing improvement districts (BID and HID).



Liverpool

Liverpool suffered from economic and functional obsolescence during the second half of the 20th century as the port and industrial base declined, resulting in population loss and severe social, economic and environmental problems. The loss of population and decline in the economy of the city resulted in inadequate demand and maintenance on the city's historic buildings. The recent increase in public and private investment improved the economy and environment of the city but has been concentrated in the city centre. Major challenges for Liverpool is to ensure that the regeneration benefits are spread beyond the city centre and that the city's historic environment is adequately conserved and continues to be a key driver in the city's regeneration. Further an appropriate and equitable balance between conservation of the historic environment and delivering appropriate new buildings has to be achieved.

Liverpool

Recent increase in public and private investment improved the economy and environment of the historic centre

Pressure on the historic urban fabric

Key problems and challenges concerning "Visual integrity" of the historic urban landscape are:

- To preserve historic buildings at risk of deterioration (providing guidance);
- To incite owners who are absentee, have unrealistic expectations and/or limited interest in cultural heritage or capacity to carry out repairs;
- To control attic extensions and roof-top plant;
- To ensure that the design of new developments (architecture) respects its historic, spatial and townscape characteristics of its setting, achieving an exciting and balanced blend of historic and contemporary buildings, public spaces and townscape;
- To protect the key views and the views of landmark buildings;
- To ensure that the scale of new development does not dominate the historic character of the site;
- To animate the redundant dock water-spaces without damaging their visual and historic integrity.

Visual integrity

Proper preservation of the historic fabric/ supporting private actors

Proper integration of new architecture/ developments

Protecting key views and the views of landmark buildings





Key problems and challenges concerning the "Integrated revitalisation to balance/ adapt the uses/ functions of the historic urban landscape to the different stakeholder needs" are:

- To reconnect the city centre with the waterfront and attracting the waterfront;
- To create a positive image and identity;
- To find and achieve sustainable new uses for redundant historic buildings, docks and sites (industrial obsolescence).

Liverpool

Integrated revitalisation/ balancing the needs

> Finding/ achieving new uses for derelict buildings/ sites

Connecting historic area with surrounding

with surrounding

Community involvement/ stimulation of cooperation/ PPP

Development/ review of Management Plans for historic urban landscapes

Further Liverpool is going to focus on following issues:

- To establish a refreshed vision, objectives, principles and actions for the future management of the historic urban landscape;
- To improve the management of change and preservation of the historic urban landscape;
- To improve the understanding of the local community of its heritage and historic environment as well as its engagement in the management and preservation of it. As well as to convince the development industry that the heritage is an opportunity and not a threat.

Lublin

The historic urban area has blossomed since the Middle Ages, when Lublin was one of the main cities of the Kingdom. The decline of the city importance during the 19th and 20th century led on the one hand to the slow decline of the ancient urban texture (but with relatively little destruction or "modernisation" due to the lack of economic development pressure); on the other hand this came along with growing social and structural problems. Since the 1990s the upgrading of the historic urban texture (infrastructure and public space) has been one of the municipal priorities and is advancing constantly. A major challenge, besides the further revitalisation of the Old Town, is the re-development of the surrounding historic city centre in accordance with the historic urban texture, using the historic urban landscape as asset.

Lublin

Upgrading of the historic urban texture has been one of the municipal priorities and is advancing constantly





Key problems and challenges concerning "Visual integrity" of the historic urban landscape are:

Lublin

To incite the qualitative rehabilitation and maintenance of private owned historic buildings (protecting the cultural heritage values; upgrading the living standards/ housing infrastructure e.g. greened backyards, improved sanitation facilities, etc.). There is the problem that some of the historic buildings belong to low-income owners, which thus have difficulties in financing the necessary rehabilitation and preservation work;

Visual integrity

financing the necessary rehabilitation and preservation work;

To regulate the advertisement/ commercial signs in public space in

Proper preservation of the historic fabric/ supporting private actors

accordance with the historic urban landscape needs;

Raising the awareness by relevant stakeholders

To implement the visual integrity requirements into plans and regulations;

Advertisement/ commercial signs in public space

 To raise the awareness and present the cultural heritage values to owners, inhabitants and tourists.

> Integrated revitalisation/ balancing the needs

Key problems and challenges concerning the "Integrated revitalisation to balance/ adapt the uses/ functions of the historic urban landscape to the different stakeholder needs" are:

Improving (alternative) mobility and accessibility

Redeveloping the area north of the Old Town (the former Jewish quarter
at the bottom of the castle) for new functions for the historic centre as it
has become a site of temporary structures and small businesses. A large
part of the area is occupied by the disorganised regional bus station,
which should be replaced to the area of the railway station to create better development conditions for the city centre;

Supporting/ attracting (local) economy/ balancing traditional and chain stores

 To provide a good connection between the railway station and the historic centre;

Securing the housing function/ social mixture

To provide multimodal public transport and parking space around the historic centre, improving the accessibility and reducing the traffic inside the historic centre;

Improving public and green space/ recreational facilities

 To involve the stakeholders in the revitalisation process and the maintenance of the cultural heritage (achieving lasting cooperation (PPP) and understanding of each other needs);

Connecting historic area with surrounding

 To support local small and medium sized enterprises as well as attracting new businesses and functions to the city centre;

> Community involvement/ stimulation of cooperation/

To secure the housing function in the Old Town and city centre: Often after rehabilitation housing space is turned into commercial space (e.g. hotels, bank, restaurants, etc.) because a higher rent can be achieved;

Improvement of institutional/ management structures

 To secure that former low and middle income households can (at least partly) stay in their apartments after renovation works (rents often rise so high that they can not afford to stay in the Old Town);

To set up efficient institutional structures in support of the integrated

revitalisation and management of the cultural heritage as well as in

To improve public and green space with recreation facilities:

support of actions from private stakeholders.

Naples

Naples

Naples historic centre is densely populated, mainly with low-income households. This comes along with low level of education going along with an unemployment rate of 17,8% (lack of employment perspectives, in particular for the youth, leading to heavy social problems: black labour and crime). Naples challenge for the historic urban landscape is its sustainable revitalisation (strong rehabilitation needs), avoiding gentrification and preserving the cultural identity of the area at the same time.

Strong rehabilitation needs

Avoiding gentrification and preserving the cultural identity at the same time



Key problems and challenges concerning "Visual integrity" of the historic urban landscape are:

- To secure a qualitative rehabilitation and maintenance of historic buildings and monuments, both public and private, which are in decay (low quality of housing);
- Creation of financial products/ instruments/ programs to stimulate the proper rehabilitation of private historic buildings;
- To ensure that the design of new developments (architecture) respects the historic, spatial and townscape characteristics of its setting in a contemporary manner (quality standards).

Key problems and challenges concerning the "Integrated revitalisation to balance/ adapt the uses/ functions of the historic urban landscape to the different stakeholder needs" are:

- To improve the precarious environmental conditions e.g. high level of acoustic and atmospheric pollution due to high level of individual (car) traffic (lack of good alternative transport means);
- To secure traditional shops and retail trade structure as these are struggling to survive (people shop in out-of inner city shopping malls);
- To set up new governance structures for a better coordination of the revitalisation activities.

Further Naples is going to focus on following issues:

- Re-development of large-scale buildings;
- Development of the general plan for the integrated revitalisation of the historic centre, together with a Management Plan for the cultural heritage.

Naples

Visual integrity

Proper preservation of the historic fabric/ supporting private actors

Proper integration of new architecture/ developments

Integrated revitalisation/ balancing the needs

Improving (alternative) mobility and accessibility

Supporting/ attracting (local) economy/ balancing traditional and chain stores

Improvement of institutional/ management structures

Development/ review of Management Plans for historic urban landscapes

> Revitalisation of large-scale buildings



Poitiers

Poitiers is an administrative city (regional and county capital) with a highly sophisticated economy based on different services and industries. Further it has a famous university, which accounts to the large number of students in relation to the rest of the population. The close by science, technology, education and entertainment park 'Futuroscope' (25 km) attracts 1.5 Mio. visitors/ year. These conditions result in a low unemployment rate. Despite the economic success, the maintenance of the cultural heritage and turning it into a stronger economic asset could be improved. To this belongs

- To work out the role of the historic centre for the entire town and its relations;
- To connect the urban cultural heritage with the natural heritage around the city.

Key problems and challenges concerning "Visual integrity" of the historic urban landscape are:

• To integrate contemporary architecture without harming the historic, spatial and townscape characteristics.



Key problems and challenges concerning the "Integrated revitalisation to balance/ adapt the uses/ functions of the historic urban landscape to the different stakeholder needs" are:

- To promote and provide multimodal, alternative public transport in the historic centre (mobility);
- To improve the accessibility for handicapped and make them able to experience the cultural heritage;
- To develop long-term cooperation between stakeholders and involve them, in particular property owners, in support of the further development of the historic urban landscape;
- To maintain the level of economic activities in the historic centre (some economic activities shifted out of the town centre; out-of inner city shopping malls pressure the inner city retail trade, which looses traditional stores, being replaced by chain stores);

Poitiers

Economic successful town

Maintenance of the cultural heritage and turning it into economic asset could be improved

Visual integrity

Proper integration of new architecture/ developments

Integrated revitalisation/ balancing the needs

Improving (alternative) mobility and accessibility

Securing multifunctionality/ balancing the different needs

Supporting and attracting (local) economy/ balancing traditional and chain stores

Securing the housing function/ social mixture

Connecting historic area with surrounding

Attracting tourism/ dealing with the impacts of tourism

Presenting the historic urban landscape to tourists and inhabitants

Improving energy efficiency of historic urban fabric

Community involvement/ stimulation of cooperation/ PPP



- To keep the historic centre alive (mainly service activities are there; there
 is a lack of free time services as bars, restaurants, etc. to keep life also at
 night; further during the 3 months students' summer break, the students
 leave town going home to save rent the flats are over this time tenantless);
- To prevent the historic centre from gentrifying (so far a good social mixture could be maintained);
- To present the historic urban landscape in a new way to inhabitants and tourists (e.g. through using visual/ digital arts and techniques which are used in the 'Futuroscope' park or are developed by the university).
- To attract more tourism to the historic centre and prolong their stay by linking the historic centre with the 'Futuroscope' park and natural attraction of the surrounding (in comparison just few tourists come to visit the historic centre, most of them stay only at the 'Futuroscope' park); for that they have to develop a (regional) marketing strategy and to improve the tourism infrastructure (e.g. more 3-4 star hotels);
- To better manage the historic urban landscape and its development (balancing the preservation needs with the future-oriented development needs);
- To reduce the CO₂ emission of the historic centre e.g. through improvement of the energy efficiency of historic buildings.

Regensburg

Regensburg historic centre is in very good conditions. Most buildings are professionally restored and the heritage values are preserved. There is a vital mixture of housing, retail facilities and restaurants. Nevertheless, Regensburg's major task is the management to maintain its cultural heritage values. Further the overall city is growing rapidly increasing steadily the pressure on the housing market. The demand for new infrastructure, modern buildings to house new communal functions and improvement of the public transport scheme needs is increasing and has to be well-balanced with the protection of the tangible and intangible cultural heritage assets.

Key problems and challenges concerning "Visual integrity" of the historic urban landscape are:

- To develop and implement new instruments to preserve the visual integrity of the historic urban landscape;
- To integrate new architecture into the historic cityscape without harming the historic, spatial and townscape characteristics;
- To develop a methodology to adjust large-scale projects to the development needs of the historic urban landscape and to decide about their importance;
- To integrate large-scale structures (e.g. large-scale retail) in the small-scale historic structure;
- To integrate new telecommunication infrastructure in the historic centre;
- To communicate the cultural heritage values to the different target groups.

Regensburg

Historic centre in very good conditions

Major task is management to maintain its cultural heritage values and balance the development and preservation needs

Visual integrity

Proper integration of new architecture/ developments

Raising the awareness by relevant stakeholders

Management Plans for historic urban landscapes



Key problems and challenges concerning the "Integrated revitalisation to balance/ adapt the uses/ functions of the historic urban landscape to the different stakeholder needs" are:

- To improve multimodal public transport in the historic centre (mobility);
- To strengthen the historic centre as location for local and (sub-)regional retail trade, keeping a good balance of traditional local stores and chain stores;
- To support new business ideas (in particular in relation to the demographic change) to settle their businesses in the historic centre;
- To strengthen the housing function for multiple target groups (families, cross-generational housing; handicapped; currently flats are converted to – more lucrative – single apartments);
- To improve the attached housing infrastructure (courtyards, adjacent public space in front of buildings, parking for inhabitants, etc. to improve the quality of life);
- To make it a true experience and marketing the cultural heritage, in particular to international tourists; guiding systems;
- To secure the multi-functionality of the historic centre and balance the (conflicting) needs of the stakeholders, in particular the demands of retail, tourists and inhabitants (e.g. increasing product offers for tourists and decreasing supply for inhabitants, lack of supermarkets in the Old Town);
- To improve the energy efficiency of historic buildings;



Regensburg

Integrated revitalisation/ balancing the needs

Improving (alternative) mobility and accessibility

Securing multifunctionality/ balancing the different needs

Supporting and attracting (local) economy/ balancing traditional and chain stores

Securing the housing function/ social mixture

Improving public and green space/ recreational facilities

Attracting tourism/ dealing with the impacts of tourism

Presenting the historic urban landscape to tourists and inhabitants

Improving energy efficiency of historic urban fabric

Community involvement/ stimulation of cooperation/ PPP

Improvement of institutional/ management structures

Development/ review of Management Plans for historic urban landscapes



Further Regensburg is going to focus on following issues:

- Development of a management system for the historic urban landscape together with relevant stakeholders;
- Setting up of a 'Steering committee' for the Old Town, which serves to early recognize possible conflicts of urban planning developments and to warrant the compatibility of construction measures with the needs of the historic urban landscape;
- Improving communication and cooperation with and between the stakeholders in support of the protection and further development of the historic urban landscape.

Sighisoara

Sighisoara's historic urban landscape has improved in the last years, in particular the improvement of the infrastructure. But there is still a strong need for the rehabilitation of the historic buildings and monuments.

Key problems and challenges concerning "Visual integrity" of the historic urban landscape are:

- To rehabilitate the historic housing and monumental heritage, both public and private, which is in decay;
- To incite the qualitative rehabilitation/ maintenance of private owned historic buildings (the problems is that most of the historic buildings belong to low-income households, which thus have difficulties in financing the necessary rehabilitation and preservation work);
- To control and maintenance the invasion of "flora" (green areas) into the historic parts, which threatens the heritage infrastructure.

Key problems and challenges concerning the "Integrated revitalisation to balance/ adapt the uses/ functions of the historic urban landscape to the different stakeholder needs" are:

- To improve the accessibility of the citadel (for inhabitants!) and to resolve the traffic problem that transits the town centre (pollution);
- To combine the urban cultural heritage with the natural heritage attractions around the city (development of a sustainable (regional) tourism marketing strategy);
- To keep traditional commercial activities and shops for the daily demand in the town centre; in general they are replaced by handcraft stores for tourists and commercial stores for middle to high income classes (stores for products with status symbols);
- To secure the housing/ residential function in the town centre (houses are turned into tourist facilities because it is more profitable);
- To link the citadel and its "downtown" area, keeping them together as the town centre;
- To sustain the town centre as place for all stakeholders, not only tourists (tourist invasion; balancing the tourist and inhabitant needs);
- To make use of the tourism potential to develop economic activities (not only in tourism);
- To protect the downtown area from periodical floods.

Sighisoara

Historic centre's infrastructure has improved in the last years,

Strong need for rehabilitation of the historic buildings and monuments.

Visual integrity

Proper preservation of the historic fabric/ supporting private actors

Integrated revitalisation/ balancing the needs

Improving (alternative) mobility and accessibility

Securing multifunctionality/ balancing the different needs

Supporting/ attracting (local) economy/ balancing traditional and chain stores

Securing the housing function/ social mixture


Attracting tourism/ dealing with the impacts of tourism

Development/ review of Management Plans for historic urban landscapes



Further Sighisoara is going to focus on following issue:

 Development of a management plan for the implementation of Sighisoara's strategy plan (15 years vision) with a particular focus on the preservation and further development of the historic urban landscape.



<u>Valencia</u>

In Valencia historic neighbourhoods suffered for years serious degradation, resulting in the decline of its resident population. This was partly due to the non-existent culture of preservation, particularly in the 1970s and 80s. It was not until the 1990s that Valencia began to show an interest in recovering its historic centre, linking it with the socio-economic development. Within the historic centre the situation could be improved considerably (80-90% is rehabilitated), but other historic neighbourhoods outside the historic centre are still in need of an adequate revitalisation. The challenge for the historic centre is to maintain and manage the achieved improvement.

Valencia

Historic centre well revitalised

Other historic neighbourhoods are still in need of an adequate revitalisation



Key problems and challenges concerning "Visual integrity" of the historic urban landscape are:

 Physical deterioration of the historic buildings because often low-income households own and inhabit these buildings (senior citizens; ageing society) lacking the financial resources for the rehabilitation work.



Key problems and challenges concerning the "Integrated revitalisation to balance/ adapt the uses/ functions of the historic urban landscape to the different stakeholder needs" are:

- Involvement of stakeholders in the process;
- Lack of recreational and green areas;
- Loss of positive image and identity;
- Diversification of uses in historic urban landscapes, converting historic buildings into attractive areas for economic and social activities;
- Change of the neighbourhoods into leisure centres where residential use becomes a secondary use;
- Danger of development of ghettos due to immigration of (illegal) foreigners with low-income and increasing delinquency.

Further Valencia is going to focus on following issue:

- Improvement of the urban environment and public space;
- · Improvement of the residential and heritage quality;
- Improvement of the social and cultural facilities;
- · Encouragement of economic and tourist activities;
- Integration of new residents and cultures;
- · Improvement of accessibility;
- Improvement of the intervention and image of historic neighbourhoods.

Valencia

Visual integrity

Proper preservation of the historic fabric/ supporting private actors

Integrated revitalisation/ balancing the needs

Improving (alternative) mobility and accessibility

Securing multifunctionality/ balancing the different needs

Supporting and attracting (local) economy/ balancing traditional and chain stores

Improving public and green space/ recreational facilities

Community involvement/ stimulation of cooperation/ PPP



Valletta

Valletta's rich architectural and archaeological fabric provides sample scope and opportunity (economic and social) for restoration and adaptive re-use. The main 'monuments' are in the restoration and rehabilitation program led by the State (Restoration Unit) and Heritage Malta. But the private sector also invested considerably in private houses, palatial buildings and private-public partnership schemes targeting heritage assets. The conflict between the preservation needs of the cultural heritage assets/ fabric and the development needs is symptomatic to the case of Valletta, the Harbour area. This lies in the very densely populated area inhabited predominantly by a commuter society (people commute out; little space for new developments); a city state, which is an administrative and economic hub (people commute in; island state economy: local stores; public administration; tourism) and the geographic and morphological conditions (fortified town, peninsular formation, not easy accessible).

These components have a direct effect on the urban historic landscape of Valletta, both, in fabric (architecture and tangible heritage) and in texture (population and intangible events). These are interdependent and sustainable growth and conservation, which are also interdependent, may create a paradox in management terms.

Key problems and challenges concerning "Visual integrity" of the historic urban landscape are:

- Owners extend their historic buildings with building extensions/ top mounting;
- Historic buildings in need for rehabilitation, but inhabitants are often lowincome households and/ or predominantly aged (60+; aging society);
- new architecture proposals which do not respect the historic fabric and landscape.

Key problems and challenges concerning the "Integrated revitalisation to balance/ adapt the uses/ functions of the historic urban landscape to the different stakeholder needs" are:

- Limited space for development in the dense historic urban area (conflict between preservation and development needs);
- Traffic congestions coming along with pollution, increasing health risks and degeneration of the historic fabric, because of high amount of commuters and insufficient public transport system;
- Need for integrated management and planning systems;
- 7-9 % of vacant houses and dwellings (although (social) housing initiatives and other financial/ economic and social initiatives were launched, the problem persists);
- Cost of restoring the cultural heritage landscape does not balance out with the adaptive re-use and therefore planning or social gain may be lost in the proposal (feasibility and viability).

Main 'monuments' are in restoration and rehabilitation program

> Conflict between preservation and development needs

> > Visual integrity

Proper preservation of the historic fabric/ supporting private actors

Proper integration of new architecture/ developments

Raising the awareness by relevant stakeholders

Integrated revitalisation/ balancing the needs

Improving (alternative) mobility and accessibility

Finding/ achieving new uses for derelict buildings/ sites

Community involvement/ stimulation of cooperation/ PPP

Improvement of institutional/ management structures

Development/ review of Management Plans for historic urban landscapes



Further Valletta is going to focus on following issue:

- Development of a policy framework and action plan, which includes a integrated management system, for the sustainable preservation and further development of the historic urban landscape;
- Involvement of the community and social inclusion (Social Inclusion Partnerships) through the cultural heritage and supporting non governmental organization initiatives to motivate residents to own projects and empower to implement projects;
- Development of effective financial measures to incite projects and the preservation of historic buildings;
- Raising the awareness by the stakeholders about the historic urban landscape needs;
- Improving the accessibility and mobility in the historic centre;
- Reviewing the urban design guidelines.



Vilnius

Vilnius has a rich cultural heritage. In the early 1990s the Old Town became attractive for investors and for economical well off people. The Old Town became vibrant and the most attractive part of the city (positive image, good quality), at the same time neglected parts in remote areas of the Old Town still exist: public spaces, historic buildings, pedestrian routes and semi-private/public yards in need of rehabilitation. The rapid change of the economy made an impact on the functional use of the Old Town, too: The growth in number of shops, restaurants, hotels, etc. forced the decline of residential flats and gentrification tendencies take place (social housing is very limited).

Vilnius

Old Town became vibrant and most attractive part of the city since the 1990s

There are still neglected parts in remote areas of the Old Town



Key problems and challenges concerning "Visual integrity" of the historic urban landscape are:

- The development of high-rise buildings close to the historic urban landscape are threatening its integrity;
- The new architecture of buildings does not sufficiently respect its historic, spatial and townscape characteristics of the Old Town;
- Bad maintenance of historic buildings and their inner yards, whose owners have not the financial capacity and knowledge for the proper rehabilitation and maintenance work;
- Improvement of the public funding system for the preservation of monuments, their regular maintenance and the support of private rehabilitation and maintenance work (in particular for yards to improve the recreational and green space functions).

Key problems and challenges concerning the "Integrated revitalisation to balance/ adapt the uses/ functions of the historic urban landscape to the different stakeholder needs" are:

- To improve a multimodal (public) transport in the historic centre (limiting the access for motorised individual traffic, more pedestrian and cycle friendly);
- To stimulate the multi-level exchange with sub-ordinate institutions and public-private partnerships/ cooperation with the private sector (investors) and the local community (citizens and entrepreneurs) in support of the revitalisation process, raising the awareness about the cultural heritage values and needs;
- To connect the Old Town with the riverside as recreational area;
- To attract more cultural and conference tourism (development of tourism development strategy/ tourism marketing concept);
- To secure the housing function for all income households in the Old Town:
- To improve the attractiveness of public space and semi-public/ private yards for recreational purposes, in particular in remote areas of the Old Town.



Vilnius

Visual integrity

Proper preservation of the historic fabric/ supporting private actors

Proper integration of new architecture/ developments

Protecting key views and the views of landmark buildings

Integrated revitalisation/ balancing the needs

Improving (alternative) mobility and accessibility

Securing the housing function/ social mixture

Improving public and green space/ recreational facilities

Connecting historic area with surrounding

Attracting tourism/ dealing with the impacts of tourism

Community involvement/ stimulation of cooperation/ PPP

Waterside development



Table 2: Key problems, challenges and thematic focuses of the partners

	Graz	Liver- pool	Lublin	Nap- les	Poi- tiers	Regens -burg	Sighi- soara	Valen- cia	Vall- etta	Vil- nius
Visual Integrity		poor		100	1.0.0	Duig	Journa	J.u	Olla	muo
Proper preservation of the historic fabric/ supporting private actors		х	х	Х			х	х	Х	х
Proper integration of new architecture/ developments		Х		X	Х	х			X	Х
Protecting key views and the views of landmark buildings		Х	х							
Advertisement/ commercial signs in public space			х							
Raising the awareness by relevant stakeholders			х		х	Х			Х	
Integrated Revitalisation/ Balancing the needs										
Improving (alternative) mobility and accessibility	Х		х	Х	Х	х	х	х	Х	х
Securing multi-functionality/ Balancing the different needs					Х	х	х	х		
Supporting/ attracting (local) economy/ balancing traditional and chain stores	x	х	х	X	х	х	х	х		
Securing the housing function/ social mixture			х		Х	х	Х			Х
Improving public and green space/ recreational facilities	х		х			Х		х		х
Finding/ achieving new uses for derelict buildings/ sites		х							Х	
Connecting historic area with surrounding		Х	х		Х					х
Attracting tourism/ dealing with the impacts of tourism			х		Х	х	х			Х
Presenting the historic urban landscape to tourists and inhabitants					х	х				
Improving energy efficiency of historic urban fabric					х	Х				
Community involvement/ stimulating cooperation/ PPP	Х	х	х		х	х		х	X	х
Improvement of institutional/ management structures	X		х	X		х			Х	
Development/ review of Management Plans for historic urban landscapes	X	х	х	X		х	х		Х	
Revitalisation of large-scale buildings				X						
Waterside development		Х								X



3.3 Overview about experiences and good-practice examples

Experiences and good-practice examples

In this sub-chapter the experiences and good-practice examples of the partners within the HerO topic are presented.

<u>Graz</u>

Urbact II: HerO

Graz

Graz has implemented following policies and regulations to preserve the historic urban landscape and bring it into accord with the urban development:

Regulations for proper preservation of historic fabric/ protecting key views

Old Town Conservation Act of Graz (Grazer Altstadterhaltungsgesetz):
 It is a law for the preservation of the Old Town, introduced in 1974. This act protects the appearance of the historic centre in its entirety. The Act protects architectural monuments as well as streets and squares, small monuments, open spaces, etc.

Instruments for the proper rehabilitation of private historic buildings

 Commission of authorised experts for the Old Town (Altstadtsachverständigenkommission): The commission discusses design components of all building projects (for old and new buildings), approving it or giving advice for improvement; in general their decision is taken over by the public administration.

Proper integration of new architecture/ development

Monument Protection Act (Denkmalschutzgesetz): The law of 1923 concentrates on outstanding historic monuments and goes beyond the outward appearance of the Old Town Conservation Act to include the whole dimension of the building material and the traditional appearance.

Improving accessibility and the experience of the historic urban landscape for handicapped

 World Heritage Coordination Body (Weltkulturerbe-Koordinierungsstelle): Tasks: Control of ongoing projects concerning regulations and requirements as world cultural heritage city; observation of constructional measures within the work heritage site; mediator in cases of conflicts, etc.

Implementation of structures to manage historic urban landscape

 Buliding code (Bauordnung): All building permits in the historic centre are subject to the provision of the Old Town Conservation Act and the Monument Protection Act.

Management Plans

Management Plan: The Management Plan it is a sort of recommended action plan, a guideline for operation and strengthens the protection of the cultural heritage within the World Heritage Zone, regarding the international instructions of the UNESCO and the references of the Monument protection.

Master Plans

Master Plan: The Master Plan is a cartographic presentation, a scientific
basis for the treatment of protection, planning and development in the Old
Town. It defines the framework for new developments, possible replacements or enhancements in detail (height, volumes, parcels and/or building lines, roof-characteristics, materials, main descriptions of possible usages/ functions and welcomed architectural features like proportions,
etc.). This not only for individual buildings, but also for urban-structural
elements (e.g. parking places).

All these policies and regulations are perceived as good-practice by Graz.

Further Graz has profound experience with

- bringing new architecture with new needed functions/ space into the historic urban landscape without disturbing the overall value of the existing world heritage protected environment (e.g. "Department Store Kastner & Öhler", "Pfauengarten");
- grant scheme for private owners to rehabilitate their buildings, preserving the cultural value;
- improving the accessibility for handicapped in the historic centre.



<u>Liverpool</u>

Liverpool concentrates its revitalisation approach on a heritage-led regeneration. It has produced a complex set of urban planning documents to preserve and further develop the historic urban landscape (the **bold** marked "documents and programs" are perceived as good-practice by Liverpool):

- Liverpool Vision's Strategic Regeneration Framework (2001): This document provides a framework to strategically guide the economic and environmental regeneration of Liverpool's city centre. It includes 7 priority action areas, which are all within the World Heritage Site or its Buffer Zone.
- Liverpool City Council Unitary Development Plan (2002): This document is the city-wide development plan for Liverpool. Its production was a statutory requirement and it is a framework to guide development and protect the environment.
- Liverpool Urban Design Guide (2003): This document is supplementary planning guidance which establishes good urban design principles in a Liverpool context. It aims to raise the standard of urban design in the city.
- Liverpool World Heritage Site Management Plan (2003): This document represents the consensual framework for the conservation and management of the World Heritage Site. It contains a vision, objectives and actions for all issues connected with the outstanding universal value of the WHS.
- Study of Heritage Merit and Heritage Need (2005): This document includes an assessment of every building in the WHS in respect of their architectural/ historic interest and their condition.
- Supplementary Planning Document to guide the land use development, design and location of new development and conservation in the WHS: This document is still in production but will be a key document in ensuring that new development and conservation work respect the significance of the WHS.
- Variety of Master Plans to deliver co-ordinated redevelopment of large sites: These documents vary considerably in content and format but essentially, they all seek to ensure that each large site covered by the master plan is delivered in a co-ordinated and coherent manner.
- High-rise buildings an urban design and policy analysis: This document is an analysis of factors and existing policies which should be considered and should inform the design and location of future tall buildings in the city.



Regulations for proper preservation of the historic fabric/ protecting key views

Instruments for the proper rehabilitation of private historic buildings

Proper integration of new architecture/ development

Events to communicate the cultural heritage value

Handling high-rise buildings

Community involvement / stimulating cooperation/

Implementation of structures to manage historic urban landscape

Management Plans

Master Plans

Waterside development



Further a Townscape Heritage Initiative for Buildings at Risk (BAR) in the WHS including the appointment of "Buildings at Risk"-Officer and a "Buildings at Risk"-Program has been established. The BAR-Officer and the BAR-Program assist owners with advice and a series of grant schemes to rehabilitate their buildings, preserving their cultural value.

English Heritage (an government's statutory adviser which exists to protect and promote England's historic environment and ensure that its 'past' is researched and understood) established the **Historic Environment of Liverpool Project (HELP)** in 2001. This project had as objective to bring all the different organisations within the development of the cultural heritage together, setting up a durable network. This project improved considerably the understanding and management of the historic environment. Further English Heritage invests time and resources into improving the conservation and celebration of the historic environment of Liverpool.

Further Liverpool has profound experience within

- waterside re-development (transforming the old commercial harbour into a new quarter with diversified public and private functions; multifunctionality),
- working with developers/ investor for the development of derelict sites,
- integration of new buildings in the historic urban landscape (also highrise buildings),
- setting up formal as informal partnerships and community engagement projects in favour of the preservation and further development of the historic urban landscape,
- celebrating the cultural heritage to improve its understanding within the inhabitants.

Lublin

Lublin has been working on the revitalisation of the Old Town since 1995. The revitalisation bases on the outlines of the "Strategy for the revitalisation of the Old Town" together with concept designs for public space improvement. The revitalisation activities have concentrated successfully on

- improvement of public space, technical infrastructure, public safety and accessibility,
- supporting cultural activities to bring life to the Old Town and communicate the history and the cultural value,
- supporting tourist-oriented activities, ground floor business activities and cultural oriented businesses.

Lublin

Instrument for proper rehabilitation of private historic buildings

Supporting economic/ social/ cultural activities

Improving public and green space




Within the surrounding historic centre the main street has been successfully revitalised (e.g. pedestrian zone) and both, in the Old Town and the historic centre, the municipality has supported the rehabilitation of historic listed buildings and important historic monuments (e.g. funding program for the rehabilitation of private historic buildings).

Lublin has profound experience with involving the local community.

<u>Naples</u>

Naples has produced following main acts and regulations to preserve and further develop the historic urban landscape:

- The new general town-planning scheme (2004): The main urban planning instrument to define and rule the interventions on the territory and in particular the historic centre.
- Road Regulation (2001): It is one of the attachments of the Municipal urban traffic plan. In this document are identified, among the streets belonging to the main road network and the to the local road network, the streets belonging to the historic centre. Particular rules are stated also concerning also the preservation of the stone pavements where existing, its rehabilitation for the most important streets or its substitution with phone absorbing materials to reduce the traffic noises.
- Municipal urban traffic plan (2003): In this plan the territory of the
 Municipality of Naples is subdivided in different traffic basins, one of which,
 the basin A, is the historic centre. Inside this area the main strategies,
 constantly consolidating through the daily experience, are the restricted
 parking areas, the restricted transit areas and the pedestrian areas.
- Intervention instrument for the delivery system (2001): It replaces the old commercial plans and faces a more complex aspect because it identifies, inside the historic centre, the so called Red Zone, mostly coinciding with the historic centre area, in which there are strong limitations to the insertion of new commercial structures of medium size.
- Publicity installations plan (2000): This document has the aim to rule
 the positioning of the different publicity installations. To this end it identifies 4 different zones, in which the municipal territory is subdivided
 according to which only particular kind of installations with a precise size
 and at a certain distance are admitted. One of the four zones, the so
 called Red Zone, contains the whole historic centre, and another one
 refers to particular areas to preserve.



Instruments for the proper rehabilitation of private historic buildings

Supporting economic// social/ cultural activities



From the physical point of view following actions have been undertaken, which are perceived as **good-practice** by Naples:

- Project SIRENA: Advice and grant scheme for private owners to rehabilitate their buildings, preserving the cultural value;
- Integrated programme POLISMUSEA: It involved goods already rehabilitated and characterised by a reduced fruition. The project consisted of a series of interventions aiming at integrating and improving the fruition of isolated elements to create an "open space museum system";
- Integrated project "Naples Museum System as a Great Cultural Attractor": Aim of the project has been the promotion of the social and economic development of the area through interventions for the integrated rehabilitation and valorisation of the historical, archaeological and architectural heritage of different historical ages and of the social and cultural framework:
- Rehabilitation and re-use of historic large-scale buildings: "Albergo die Poveri" and conventual complex of "Trinità delle Monache";
- Implementation of the initiative "Art stations": Using new metro stations to exhibit arts;
- Pedestrianisation of parts of the historic centre:
- Program to support traditional SME' in historic centre;
- Supporting cultural and social initiatives to promote the historic centre;
- URBAN I projects in two deprived areas of the historic centre: In two
 areas of the historic centre (Quartieri Spagnoli 15000 inhabitants; Rione
 Sanità about 25000 inhabitants) with problems of economic and social
 exclusion and urban and environmental decay an integrated requalification through interventions in the social, economic and infrastructural fields have been done.;
- Urban archaeology.

Poitiers

Poitiers has undertaken 3 main actions for the improvement of the historic urban landscape in the last years:

- "Coeur d'Agglo": The project aims at the improvement of the public space in the historic centre: economic revitalization, reorganisation of traffic and parking (pedestrian circulated area), attracting tourism, highlighting the cultural heritage;
- Integration of new buildings with public functions in the historic centre: Library (1998); Conservatory/ museum (place of scientific and technical culture); Theater-auditorium (2008); shopping mall.
- Development of a sustainable development strategy (Agenda 21);
- Development of urban design guideline for the historic centre.

Poitiers has profound experience with:

- Lighting concepts to present historic monuments in a new way ("polychromies");
- Improving accessibility and the experience of the historic urban landscape for handicapped people (also blind ones);
- Providing social housing to secure social mixture in the historic centre;
- Involving the local community;
- Funding program for private owners to rehabilitate their buildings, preserving the cultural value.

Poitiers

Instruments for the proper rehabilitation of private historic buildings

Proper integration of new architecture/ development

Lighting concepts


Improving accessibility and the experience of the historic urban landscape for handicapped

Securing social housing/ social mixture

Improving public and green space

Community involvement/ stimulating cooperation/ PPP





Regensburg

Regensburg has set up a number of policies and management strategies to safeguard the cultural heritage values and the sustainable development of the historic urban landscape. The most important are:

- **Design Advisory board** (Gestaltungsbeirat): It is a useful and effective board, which aims to supervise the integration of new architecture into the historic cityscape and to ensure that new developments in the historic city centre are of high-quality and compatible to the heritage assets;
- Integrated vision/ concept for the retail development (recently developed): Framework for the development of retail trade in the Old Town targeting at retailers, citizens and city administration. The model will be used by the city administration for the further development of a retail trade framework and the Old Town "Management Plan" and "Development Plan";
- Old Town Protection Statues (Altstadtschutzsatzung): The purpose of the statute is to implement building measures and advertising which show consideration and respect for the existing historic buildings and for indigenous styles of design and their traditional rules. The statute applies to outside walls, roofs, roof superstructures and segments, windows and other openings, balconies, railings, overhead lines, antennas, enclosures and advertising billboards;
- Concept for an information centre for the World Heritage area: Target groups are tourists, inhabitants, professionals and children, which will be presented the theme of the UNESCO world cultural heritage in general and of Regensburg in particular...;
- Events to communicate the cultural heritage values of a place to different target groups.

Regulations for proper preservation of historic fabric/ protecting key views

Events to communicate the cult

mobility and accessibility

functionality/ balancing the different needs

Supporting economic/ social/ cultural activities

Improving public and green space

Community involvement/ stimulating cooperation/ PPP

Implementation of structures to manage historic urban landscape

Urbact II: HerO



Further Regensburg has profound experience in:

- Urban rehabilitation programs and preserving historic monuments;
- Cross-sectoral departmental co-operation via "Future workshops" to ensure a comprehensive view of the subject "Old Town";
- Pact for the Old Town: The Pact for the Old Town is a strategic alliance of public and private actors concerned looking ahead regarding Regensburg's Old Town and therefore to develop an overall concept and arrangements, to account the realization in trade-off and to corporately campaign for the location.
- Retail Trade: Spatial Clustering and Vacancy Management: Via biannual census of retail businesses and vacancies in the historic centre, classes of businesses in the same or similar commercial sectors are created (clusters) as well as a "vacancy map" via geocoding (GIS). The results are used to upgrade and strengthen the clusters (filling the vacancies with the "fitting" retail in the location or supporting relocation of retail trade) thus, strengthen the retail location. For this the post of "Person in charge of the Old Town" was founded to assist and advice new start-ups, existing businesses, house owners and real estate agents in taking the "right" decision;
- Business Founder Project: Encouragement of innovative business start-ups via the pilot project Foundation Agency Regensburg and the supportive service of Start-up Capital. The pilot project facilitates business start-ups by linking all participants and providing extensive, neutral and qualified advice and assistance. Start-up Capital Regensburg allows start-ups without having sufficient funding, in many cases in favourable i. e. low-cost locations;
- Accessibility of the Old Town: Coordinated mobility system within a pedestrian zone, which is partly open to (individual) motorized traffic;
- Multi-functionality: Achieving a mix of residential uses and retail facilities (working and living);
- **Public space**: Creating benefical conditions for Regensburg's citizens;
- **Tourism**: Marketing itself as traditional identity.





Sighisoara

Sighisoara has development several documents in support of the revitalisation of the historic urban landscape:

- Preliminary study for the rehabilitation of the citadel (2003 by the Ministry of Culture);
- Local Agenda 21 Local Plan for the Sustainable Development (2004);
- Feasibility study for the rehabilitation and preservation of the citadel and the historic downtown area (2005 by the National Institute for Monuments);
- "URBACT-support for cities" expertise (2007);
- Strategy plan with 15 year vision and 5 year action plan for the entire town (2008);
- Conservation Statute for the protection of built heritage: Regulation of heights, features of facades, colours and traditional materials for old as new buildings.

Further the infrastructure for water supply, the sewage and waste system has been upgraded and public monuments have been rehabilitated.



Valencia

The City of Valencia cooperates intensely with the Regional Authority in the field of preservation and further development of the historic urban landscape. The cooperation started in 1992 with the plan of "Integrated Rehabilitation of Valencia" (RIVA Plan) for the historic centre, which consists of five historic neighborhoods. The implementation of the RIVA Plan was coordinated by the RIVA Office, which was created by the Regional and Local Authority to lead the urban, economic and social revitalisation of Valencia's historic centre. The RIVA Plan and the RIVA Office are regarded as **good-practice**. The practice of both is currently be transfered to the Russafa area, a historic neighbourhood at the boarder of the historic centre.

80s: Special Protection Plans for the five historic neighbourhoods in Valencia's city centre

Sighisoara

Regulations for proper preservation of historic fabric/ protecting key views

Valencia



- June 1992: Signature of the Agreement "Integrated Rehabilitation Plan for Valencia" (RIVA Plan) between Valencia City Council (Ayuntamiento) and the Regional Government (Generalitat Valenciana). Implementation of the "RIVA Plan" through the "RIVA Office".
- December 1996: Proposal for the intervention in the Velluters central area (one of the five historic neighbourhoods in Valencia's city centre), which was the frame for the URBAN development Plan.
- March 2005: Signature of the Preliminary Agreement between Valencia City Council and the Regional Government for Intervention in the Russafa neighbourhood (historic neighbourhood attached to the historic centre).
- April 2005: Participatory Meetings on the Russafa Neighbourhood Intervention Plan.
- June 2007: Presentation of the initial urban revitalisation work to be carried out in the neighbourhood of Russafa. The RIVA Office is in charge of it.

Through the experience of the implementation of the RIVA Plan Valencia has **profound experience** and good-practice examples in:

- Protecting the visual integrity through special funds and plans for following themes: rehabilitation standards, design approaches; new architecture/ quality standards; visual view points; advertisement in public space; urban furniture and lighting/ illumination, etc.;
- Integration of new architecture in the historic urban landscape (new constructions have to be authorised by local and regional level: Local level - Patrimony Commission, Regional level - General Direction of Patrimony);
- Rehabilitation and adapting functions/ uses of (public) historic buildings;
- Rehabilitation of public space (improving the sojourn quality; greening; pedestrian zone);
- Grant scheme to incite and support private rehabilitation measures;
- Community participation;
- Introducing social infrastructure in historic neighbourhoods;
- Social housing (balancing the rent in historic neighbourhoods);
- Methodology to evaluate possible impacts of new uses on the historic building and the urban environment;



Regulations for proper preservation of historic fabric/ protecting key views

Instruments for the proper rehabilitation of private historic buildings

Proper integration of new architecture/ development

Advertisement/ commercial signs in public space

Supporting economic/ social/ cultural activities

Securing social housing/ social mixture

Improving public and green space

Adapting uses of public historic buildings/ evaluation of possible impacts

Community Involvement/ stimulating cooperation/ PPP



Baseline Study: Status-quo of the Partner Towns



Valletta

Valletta is an example of City State. Although the Local Council has been established since the 1990s it still depends on the national agencies for direct support in restoration, redevelopment and planning. In cooperation with the national level 3 main documents for the physical revitalisation of the historic centre are the cardinal focus:

- Structure Plan: The Structure Plan for the Maltese Islands was drawn
 up in 1990 to provide strategic guidance on land use in the Maltese
 Islands. It contains 320 policies on settlements, the built environment,
 housing, social and community facilities, commerce and industry,
 agriculture, minerals, tourism and recreation, transport, urban and rural
 conservation and public utilities. It is currently going through a review
 process.
- Local Plan: The Local Plan regime is based set a framework to base decisions on land use and development over the next ten years. Malta has seven local plans or district plans. Decisions on the use and development of land clearly affect all members of the community including residents, businesses and visitors. The main purpose of the plan is to provide a land use strategy that balances environmental, economic and social issues. The Plan includes protective policies to safeguard the area's remaining open spaces and historic buildings but also highlights opportunities for development. The plan will be implemented by both Government and the Private Sector. The Grand Harbour Local Plan includes Valletta and was approved by the MEPA board and endorsed by the Minister for Rural Affairs and the Environment.
- Urban Conservation Area and Area of High Landscape Value: Through UCO 1 the Conservation Area for Valletta was established in 1994. The UCA establishes parameters for development and channels development, restoration and rehabilitation and minor interventions in the historic cores. In 1994 a UCA Guidelines publication also was developed and compiled by MEPA to further assist the general public on permitted development. There are other ancillary measures for urban conservation. This falls under scheduling. Currently there are various assets in Valletta graded (1-2). The most extensive scheduled area are the fortifications which include an Area of High Landscape Value which covers the protection and visual integrity of the Valletta peninsula.

In addition revitalisation projects have been launched through Action Plans and Planning Briefs, which in particular have targeted the socio-economic development (i.e. St. Elmo and Environs, the Valletta Waterfront, Il-Biccerija and the main core).

Further planning legislation has been introduced to secure the **visual integrity** of the historic urban landscape:

- Design Guideline (Urban Conservation Area Level);
- Determining building heights and major development proposals (Local Plan Area Level);
- Development Guidelines for physical development and shapes.

Valletta has **profound experience** and good-practice examples in:

- Regeneration practices through private-public initiatives: The Cruise Liner Terminal at the Waterfront was a PPP redevelopment project to restore, rehabilitate and adaptively re-use the area;
- Working with "Statements of Significance" as part of the development brief for investors, which state the kind of development wanted by the municipality and what the development has to respect (framework for the development project);

Vallotta

Regulations for proper preservation of historic fabric/ protecting key views

Events to communicate the cultural heritage value

Improving (alternative) mobility and accessibility

Supporting economic/ social/ cultural activities

Community involvement/ stimulating cooperation/ PPP



Valletta

- Regeneration possibilities through the application of events: Several different kind of events which target at locals to visit Valletta during nighttime and enliven Valletta through cultural/ recreational events;
- Results of social inclusion through heritage initiatives on the intangible level: Valletta uses heritage initiatives to promote NGOs and projects, which foster social inclusion;
- Alternative mobility and accessibility: e.g. Park and Ride, Electric Mini Cabs and CVA: using less cars through Polluter Pays Principle.





Vilnius

Vilnius main 3 documents for the revitalisation of the Old Town have been:

- Vilnius Old Town Revitalization Strategy (approved by Vilnius City Council 1996, by Lithuanian Government 1997; http://www.vsaa.lt/strat/vilnius2/index2.htm);
- Vilnius Old Town Revitalisation Program (implemented annually since 1998;. http://www.vsaa.lt/index en.htm);
- Vilnius Old Town Preservation Regulations (approved by State Cultural Heritage Department 2003, upgraded version approved 2008).

In particular the Old Town Revitalisation Program has been successful, which feeds from national and municipal funds. The revitalisation program includes:

- renewal and upgrading of main public spaces, streets and adjacent historic buildings;
- revitalisation of traditional crafts (renting non-residential space to craftsmen and artists on preferential terms);
- restoration and adaptation for public needed uses of a significant number of churches, monastic and palace complexes;
- decorative lighting of architectural monuments and historic streets.

In 1998 the "Vilnius Old Town Renewal Agency" was established for the management of the Old Town (WHS) and the coordination of the Old Town Revitalisation program.

Further Vilnius has **profound experience** and good-practice example with:

- **Monitoring visual view points**: From the most important view points (17) annually the impacts on the visual integrity of the view points are checked:
- Assessing the impacts of new developments on the visual integrity:
 There is a constantly renewed 3D city GIS model data base (scale M 1:1000) that allows checking the impact of new building arrangements in the existing building context.
- Special Plan Concept for High-rise Buildings Layout (2006): The plan lays down the locations for new high rise; main concentration of high-rise buildings is on the right bank of the river Neris.



Vilnius

Regulations for proper preservation of historic fabric/ protecting key views

Handling high-rise buildings

Lighting concepts

Supporting economic/ social/ cultural activities

Improving public and green space

Adapting uses of public historic buildings/ evaluation of possible impacts



Table 3: Experiences and good-practice examples of the partners

	Graz	Liver-	Lublin	Nap-	Poi-	Regens	Sighi-	Valen-	Vall-	Vil- nius
Visual Integrity		pool		les	tiers	-burg	soara	cia	etta	nius
Regulations for proper preservation of the historic fabric/ protecting key views	Х	х				Х	х	х	х	х
Instruments for the proper rehabilitation of private historic buildings	х	х	х	Х	х			х		
Proper integration of new architecture/ developments	X	х			х			х		
Advertisement/ commercial signs in public space								х		
Events to communicate the cultural heritage value		Х				х			Х	
Handling high-rise buildings		Х								Х
Lighting concepts					Х					Х
Integrated Revitalisation/ Balancing the needs										
Improving (alternative) mobility and accessibility						х			Х	
Improving accessibility and the experience of the historic urban landscape for handicapped	x				x					
Securing multi-functionality/ balancing the different needs						Х				
Supporting economic/ social/ cultural activities			х	Х		х		х	Х	х
Securing social housing/ social mixture					Х			х		
Improving public and green space			х		Х	х		X		х
Adapting uses of public historic buildings/ evaluation of possible impacts								x		x
Community involvement/ stimulating cooperation/ PPP		Х			Х	Х		Х	Х	
Implementation of structures to manage historic urban landscape	х	х				х				
Management Plans	Х	Х								
Master Plans	Х	X								Х
Waterside development		X								



Summary and Synthesis

Background

Europe is characterised by a diversity of small, medium and large-sized towns whose historic urban landscape (historic centres) belong to the unique European and world cultural heritage. They constitute both, an integral part of European history, identity and regional diversity as well as economic. cultural and social centres for a dynamic and sustainable Europe. Rapidly changing social, economic and ecologic conditions pose a major challenge to these historic centres/ historic urban landscapes. The imbalance of progress and preservation of the historic urban fabric often results in either economic stagnancy or the loss of the unique cultural heritage and with it the loss of identity. There is the strong need for integrated sustainable urban development policies and management strategies which link the preservation of the historic urban landscapes with the socio-economic development. Thus, using the (landscape) cultural heritage assets to maintain and to strengthen the attractiveness and competitiveness of these historic towns in support of Europe's future competitiveness, sustainability and identity; this would highly contribute to the Lisbon and Gothenburg goals (cf. chapter 2.2).

EU policies directly targeting at and supporting this are not existent. But in the past several EU-funded projects took place which addressed the issue of strengthening historic towns and understanding the underlying processes that underpin the successful cultural heritage enhancement (cf. chapter 2.1). Main focus of these projects had been the revitalisation of neglected, badly maintained areas. Useful lessons learnt can be drawn and the HerO network will build up on the extracted experiences. The HerO project differs from the past projects by concentrating on the management aspects of the cultural heritage to keep the achieved and to continuously develop further the historic urban areas.

Most partner towns in the network have been working since years, some even since decades on the rehabilitation and revitalisation of their historic urban landscape and have made considerable and successful progress. Some present vital, attractive and competitive historic centres. However, the challenge today is to maintain the achieved and continuously develop the historic centres further to keep them economic, cultural and social centres for a dynamic and sustainable Europe. This requires integrated management strategies, based on a cultural heritage led urban development.

Thus, the main HerO network objective is to develop and implement integrated cultural heritage management systems as innovative tool to To develop and implement balance and coordinate the different demands and interests on historic urban landscapes to support a sustainable, future-oriented urban development, which combines the preservation of the historic urban landscape with the sustainable urban development.

Key problems and challenges within the HerO theme

For that, the network brings 10 small, medium and large-sized towns from all over Europe together, which feature unique historic urban landscapes with Baroque, Gothic, Romanesque and Renaissance styles, sizing (the historic urban areas) from 0.2-3.5 km² with inhabitants from 2,000-20,000 (cf. chapter 3.1). Most of them are quite experienced and advanced with the rehabilitation and revitalisation of their historic urban landscapes; still they are on different development stages. Nevertheless, their key problems and challenges - to keep the cultural heritage values intact and maintain (or achieve) sustainable historic urban landscapes - are similar (cf. chapter 3.2):

Background

Diversity of towns belonging to the unique European and world cultural heritage

They are posed by major challenges threatening the cultural heritage or resulting in economic stagnancy

Need for integrated sustainable urban development policies and management strategies

In the past EU-funded projects concentrated on revitalisation of neglected, badly maintained areas

HerO Network focuses on the management aspects to keep the achieved and to continuously develop further the historic urban areas.

HerO objective:

integrated cultural heritage management systems



- Proper preservation of the public and private historic buildings, monuments, open spaces and the townscape. In particular efficient instruments to incite private owners to invest in their property, preserving the cultural heritage values and supporting the sustainable urban development, have to be implemented;
- Proper integration of new architecture and development projects, respecting the historic, spatial and townscape characteristics of its setting;
- Protection of the key views and the views of landmark buildings, which strongly contribute to the distinctiveness of the historic urban landscape;
- Proper integration of advertisement and commercial signs in public space, without harming the visual integrity of the historic urban landscape;
- Raising of awareness by all relevant stakeholders about the requirements and needs of the historic urban landscapes and its value and contribution to the sustainable urban development.
- Securing the multi-functionality of historic urban landscapes (working, living, leisure, tourism functions), balancing their different needs, to have vital places;
- Supporting and attracting (local) economy, maintaining the distinct character of each historic centre (good balance of traditional and chain stores);
- Securing the housing function in historic centres and a social mixture (gentrification and segregation processes);
- Improvement of public, recreational and green spaces for inhabitants and tourist, increasing the sojourn quality and also creating non-commercial public and private "getaways"/ "retreats" for the different user groups;
- Improvement of (alternative) mobility and accessibility within the historic urban landscape to support the multi-functionality of the area and the mobility of all different groups (families, young and old people, handicapped, etc.);
- Improvement of the energy efficiency of the historic urban fabric as contribution to the lowering of the CO₂ emissions and operating costs;
- Making use of the tourism potentials (attracting tourism) and at the same time dealing with the impacts of tourism (conflicts between inhabitants and tourism needs, "museumisation");
- Finding and implementing new needed uses for derelict sites and buildings, without harming the cultural heritage values and supporting the sustainable urban development;
- Connecting physically and functionally the historic urban landscape/ historic centre with its surrounding;
- Presenting and communicating the historic urban landscape to tourists and inhabitants, raising their awareness about its value and needs;
- Involvement of the community to secure a development of the historic urban landscape which serves their needs and to gain their support, opening up their resources for this process. To this belongs also the stimulation of formal as well as informal (lasting) cooperation and public-private partnerships;
- Improvement of cross-sectoral institutional and management structures within the public administration/ authorities to secure the integrated approach;
- Development, implementation and continuous update of integrated cultural heritage management plans and systems for the further development and maintenance of the historic urban landscape.

Key problems and challenges

Proper preservation of the public and private historic fabric

Proper integration of new architecture and development projects

Protection of key views

Proper integration of adds and commercial signs in public space

Raising of awareness about requirements and needs of historic urban landscapes and its value

> Securing multifunctionality of historic urban landscapes

Supporting and attracting (local) economy

Securing housing function and social mixture

Improvement of public, recreational and green spaces

Improvement of mobility and accessibility

Improvement of energy efficiency of historic urban fabric

Making use of tourism potentials; dealing with impacts of tourism

Finding and implementing new needed uses for derelict sites/ buildings

Connecting the historic urban landscape with its surrounding

Presenting and communicating the historic urban landscape

Involvement of the community/ building up lasting partnerships

Improvement of crosssectoral institutional and management structures



Key topics to deal with in the HerO network

From these key problems and challenges 3 main topics can be derived, which towns with historic urban landscapes have to deal with to be able to balance and coordinate the different demands and interests on historic urban areas to support a sustainable, future-oriented urban development, which combines the preservation of the historic urban landscape with the sustainable urban development:

- Applying an integrated revitalisation approach which balances and adapts the use of the historic urban landscape assets to the different stakeholder needs
- Protecting the visual integrity
- Development and implementation of integrated cultural heritage management systems

Within each of the 3 topics, experiences and good-practice examples exist within the network (cf. chapter 3.3). These will be brought in the exchange and learning activities of the network.

Key topics to deal with in the HerO network

Applying integrated revitalisation approach balancing/ adapting the use of the cultural heritage assets to different stakeholder needs

Protecting visual integrity

Development and implementation of integrated historic urban landscape management systems

Integrated cultural heritage management systems

As useful and innovative instrument to effectively manage and deal with the key problems and challenges mentioned above the partners have identified integrated cultural heritage management systems/ plans.

Integrated Cultural Heritage Management Systems

An integrated cultural heritage management system is an integrated planning and strategy instrument. It determines the objectives, actions and management aspects to achieve the coordinated preservation and further use and development of historic urban landscapes and its cultural heritage. It serves as framework document (document of reference; stating the basic rules) for managing historic urban areas with its cultural heritage¹, supporting an integrated, sustainable urban development. It takes into account, balances and coordinates the different demands and needs of responsible bodies and stakeholders on the historic urban landscape. Characteristics of integrated cultural heritage management systems are:

Proactive approach, not only concentrating on the prevention, but also inducing and influencing needed development and actions;

It intervenes not only when problems come up (structural interventions), it tries to anticipate them to ensure the sustainable "maintenance" of historic urban landscapes: continuous actions instead of only singular actions; integrated approach with specific objectives to pursue instead of sectoral policies.

In general an integrated cultural heritage management plan will be updated each 5 years.

Within this issue the partners in the HerO network are at different stages: Few partners have implemented cultural heritage management systems/ plans, but there is the need for revision and/or introducing the integrated approach within the management system/ plan. The majority has no integrated cultural heritage management systems/ plans or just a concept for it. So within the learning and exchange activities there will be a special focus on this instrument, dealing with the issues of:

¹ As e.g. the Urbact operational program and its manual function as framework document for the implementation of the Urbact program.



- Content, development, adaptation and implementation of such systems;
- Involvement of relevant stakeholders (in the development and implementation process of such systems) and improvement of cross-sectoral structures within the public administration to secure the integrated approach;
- Using integrated cultural heritage management systems to improve the understanding of the historic urban landscape.

The learning and exchange activities aim at that each partner has the capacity to develop, adapt and implement effective integrated cultural heritage management systems/ plans to balance and coordinate the different demands and interests on historic urban landscapes to support a sustainable, future-oriented urban development.

Visual Integrity

As stated above, the "Visual integrity" is of high importance for the preservation of the cultural heritage values of historic urban landscapes. The network will focus its exchange and learning activities within that topic on following issues:

- Instruments and their enforcement and communication for the proper preservation of the historic fabric (rehabilitation standards/ quality; urban design guidelines, etc.);
- Instruments and their enforcement and communication for the proper integration (quality standards) of new architecture and development projects;
- Inciting property owners to invest in their property, preserving the cultural heritage values and supporting the sustainable urban development;
- Instruments and their enforcement for the protection of visual key views and the views of landmark buildings.

Integrated revitalisation approach which balances and adapts the use of the cultural heritage assets to the different stakeholder needs

Within the topic of "Integrated revitalisation approach which balances and adapts the use of the cultural heritage assets to the different stakeholder needs" the network will focus its exchange and learning activities on following issues:

- Supporting and attracting (local) economy, maintaining the distinct character of each historic centre (good balance of traditional and chain stores);
- Securing the housing function in historic centres and a social mixture (gentrification and segregation processes);
- Improving (alternative) mobility and accessibility within the historic urban landscape to support its multi-functionality and the mobility of different groups (young and old people, handicapped, etc.);
- Improving public, recreational and green spaces for inhabitants and tourist, increasing the sojourn quality and creating non-commercial public and private "getaways"/ "retreats".

Development and implementation of integrated historic urban landscape management systems

Content, development, adaptation and implementation;

Involvement of relevant stakeholders

Improvement of crosssectoral structures within the public administration

Improvement of the understanding of the historic urban landscape.

Protecting visual integrity

Proper preservation of the historic fabric

New architecture and development projects

Inciting property owners to invest in their property,

Protection of visual key views and the views of landmark buildings.

Applying integrated revitalisation approach balancing/ adapting the use of the cultural heritage assets to different stakeholder needs

Supporting and attracting (local) economy,

Securing the housing function and social mixture

Improving (alternative) mobility and accessibility

Improving public, recreational and green spaces



In order to give access to the experience gained in the network to a wider professional audience, the experience should be prepared and disseminated in a **guidebook** with guidelines for the successful development and implementation of integrated cultural heritage management plans.

Further, due to the lack of EU policies targeting at the further development of historic urban landscapes, a **strategy and policy paper** should be developed. It should call the EU commission to include specifically the preservation and development of historic urban landscapes in the next EU funding program period, stating the importance of such landscapes and areas for the Lisbon and Gothenburg goals and giving policy recommendations (for different levels) for the support of such areas.

Guidebook

Successful development and implementation of integrated cultural heritage management plans

Strategy and policy paper

Recommendations for the support of historic urban landscapes



Annex

Annex 1: 1. Questionnaire

Name of Municipality:	; population:	; size:	km²
Contact person:	; e-mail:	; Tel.:	

1. STATUS QUO SITUATION IN GENERAL

		What is the status quo of your (Built) cultural heritage and the socio-economic situation in your town?
1.1	Current Situation	
1.2	Key Problems and Challenges	
1.3	Potentials	

2. STATUS QUO SITUATION IN THE CONCERNED AREA

	Please <u>provide maps</u> on which the area concerned and the city centre is marked within the town limits; <u>state size and population</u> .	What is the status quo of the (built) cultural heritage and the socio-economic situation in the area for which the Local action Plan (LAP) ² will be developed?
2.1	Current Situation give a brief description about the kind of cultural heritage, too.	
2.2	Key Problems and Challenges	
2.3	Potentials	
2.4	Key Steps and Actions taken so far (actions, instruments, programs, policies; please send relevant documents if in English)	
2.5	Need for Action; envisaged Activities	
2.6	Intended Policies to develop/ adapt within the	



life-time of the project to
improve the status quo
improvo ino otatao que

3. LOCAL EXPECTATIONS

<u> </u>	CAL EXPECTATIONS	
		What do you want to achieve/improve in the LAP area in the life-time of the project HerO?
3.1	Goals/ Objectives	
3.2	Intended Results/ Achievements (effects)	
3.3	Intended Outputs (products/ deliverables)	
3.4	Intended Key steps and Actions to achieve Results and Outputs (process description)	

4. LOCAL SUPPORT GROUP (LSG)²

		,
		What is your intention with the LSG?
4.1	Objective	
4.2	Intended Results/ Achievements (effects)	
4.3	Intended Outputs (products/ deliverables)	
4.4	Involved Stakeholder	Please fill out the table "HerO - BLS - stakeholders.doc".

Participation at local level is a core component of the URBACT II methodology for developing urban sustainable development. In order to allow for an effective impact of network activities on local policies, each partner in the thematic network HerO has to set up a Local Support Group (LSG) till October 2008. The LSG has to gather the local key stakeholders concerned by the theme of HerO and by the city's local action plan.

The main task of the LSG group is the development of the Local Action Plan. Further it will follow the network's activities by receiving reports from the city representatives taking part in the network exchanges, and by supporting the latter in contributing to the network's activities. The Managing Authority (MA) of the partners' region should be involved in the LSG i.e. establishing a mutual dialog/communication about the topic and the development of supporting policies (inviting the MA to meetings, send reports and (draft) results to receive feedback and discuss it, etc.).

A specific budget line in each thematic network's budget will be dedicated to the meetings of the LSG and capacity building actions in favour of its members. A specific budget line will be dedicated to the participation of the Managing Authorities (covering costs for travel, accommodation and subsistence).

² Local Support Group (LSG)



4.5	Key Steps and Actions to involve stakeholders to reach results and outputs (process description)		
4.6	Status Quo of Local Support Group	No steps taken so far: Key stakeholders identified: Key stakeholders addressed: First LSG meeting has taken place: LSG has been established:	

5. LOCAL ACTION PLAN (LAP)³

<u>J. LU</u>	CAL ACTION FLAN (LAF)	
		What is your intention for the LAP?
5.1	Objective	
5.2	Intended Achievements (effects)	
5.3	Possible Content and Structure	
5.4	Key Steps and Actions to develop LAP (process description)	
5.5	With which topic/priority axis of your Operational Program (OP) is the topic of the LAP/HerO thematically connected?	
5.6	Could the results of the LAP/its implementation be funded via your Operational program?	

In the spirit of Regions for Economic Change, and in order to ensure impact of URBACT network HerO on local policies, each partner city has to develop a Local Action Plan (LAP), which will be implemented after the life-time of the project. The LAP has to be elaborated in close cooperation with the local stakeholders and with the Managing Authority of the Operational Programme of the region. The LAP has to:

- Provide the city with a concrete roadmap and range of solutions to tackle the problem identified at the start of the project HerO;
- Be drawn up in close cooperation with the Managing authority so that the opportunity for funding through the operational programs will be maximized.

³Local Action Plan (LAP)



Please give reasons for	
your answer.	

6. PROJECT EXPECTATIONS

0111	OJECT EXPECTATIONS	
		What do you expect from participating at the project HerO?
6.1	Expected Benefit/Learning	
6.2	On which Key Issues, Problems, Challenges, Solutions, Methodologies you want to exchange?	
6.3	Which support would you like to have (from the Lead Expert)?	

7. FURTHER NEEDED INFORMATION

<u></u>	THE RELEDED IN CRIMATION		
		What would you like to know from the other partners? Which information would you like to have from them?	
7.1	I would like to know from/about the other partners		
7.2	Following good practice we have in our town concerning the issue of HerO		

8. POLITICAL AND ADMINISTRATIVE BACKGROUND

		What is the political and administrative background for dealing with the Issue of Hero?
8.1	Brief description of your political and administrative structure AND decision-making process	
8.2	Which administrative departments deal with the issue of HerO?	



Annex 2: 2. Questionnaire

Name of Municipality:					
Contact person:	; e-mail:	; Tel.:			

1. INTEGRATED CULTURAL HERITAGE MANAGEMENT PLANS

1. INTEGRATED CULTURAL HERITAGE MANAGEMENT PLANS			
1.1	Do you have an implemented cultural heritage management plan?	Yes: If yes, go to question 1.2;	No: if no, go to question 1.4
1.2	Do you perceive it as a good-practice? If yes, please give some explanations about it.	Yes: Explanation:	No:
1.3	Do you see the need to adapt/ update your cultural heritage management plan? If yes, please provide some reasons for it. In which way the plan has to be updated.	Yes: <u>Explanation</u> : Go to question 1.6.	No:
1.4	Are you currently elaborating a cultural heritage management plan and the process for its implementation?	Yes: If yes, go to question 1.6;	No: if no, go to question 1.5
1.5	Do you have a concept for the elaboration of a cultural heritage management plan?	Yes: If yes, go to question 1.6;	No: if no, go to question 1.7
1.6	Do you perceive your cultural heritage management plan as an integrated one? If yes, please provide some information on the integrated approach.	Yes: Explanation:	No:
1.7	On which issues/ topics concerning the development and implementation of an integrated cultural heritage management plans would you like to exchange? What would you like to learn about it?		



2. VISUAL INTEGRITY (DESIGN APPROACHES; NEW ARCHITECTURE/ QUALITY STANDARDS; VISUAL VIEW POINTS; ADVERTISEMENT IN PUBLIC SPACE; REHABILITATION STANDARDS, ETC.)

2.1	Describe your key problems/ challenges dealing with the topic	
2.2	Score your experience dealing with the topic/ problem	 3 = Our city has successfully dealt with that topic and implementation relevant projects/actions, but we would like to improve dealing with that topic/ problem; 2 = We have started to address this topic/ problem; 1 = We do not have much experience in dealing with that topic/ problem
2.3	Describe your key actions taken so far/ your experiences/ knowledge dealing with the topic/ problem	What has been done? What has been successful?
		Do you perceive one of your action as good-practice example (please name it)?
2.4	Score your learning needs dealing with the topic/ problem	3 = We have experience dealing with that topic/ problem; 2 = We have some experience to share but a lot to learn; 1 = We want to learn from the other partners
2.5	Describe your learning needs dealing with the topic/ problem	



3. INTEGRATED REVITALISATION OF HISTORIC URBAN LANDSCAPES

3.1	Describe your key problems/ challenges dealing with the topic	
3.2	Score your experience dealing with the topic/ problem	 3 = Our city has successfully dealt with that topic and implementation relevant projects/actions, but we would like to improve dealing with that topic/ problem; 2 = We have started to address this topic/ problem; 1 = We do not have much experience in dealing with that topic/ problem
3.3	Describe your key actions taken so far/ your experiences/ knowledge dealing with the topic/ problem	What has been done? What has been successful?
		Do you perceive one of your action as good-practice example (please name it)?
3.4	Score your learning needs dealing with the topic/ problem	3 = We have experience dealing with that topic/ problem; 2 = We have some experience to share but a lot to learn; 1 = We want to learn from the other partners
3.5	Describe your learning needs dealing with the topic/ problem	



4. BALANCING/ADAPTING THE USE OF THE CULTURAL HERITAGE ASSESTS TO THE DIFFERENT ECONOMIC AND SOCIAL STAKEHOLDER NEEDS

4.1 Describe your key problems/ challenges dealing with the topic	
4.2 core your experience dealing with the topic/ problem	 3 = Our city has successfully dealt with that topic and implementation relevant projects/actions, but we would like to improve dealing with that topic/ problem; 2 = We have started to address this topic/ problem; 1 = We do not have much experience in dealing with that topic/ problem
4.3 escribe your key actions taken so far/ your experiences/ knowledge dealing with the topic/ problem	What has been done? What has been successful? Do you perceive one of your action as good-practice example (please name it)?
4.4 core your learning needs dealing with the topic/ problem	3 = We have experience dealing with that topic/ problem; 2 = We have some experience to share but a lot to learn; 1 = We want to learn from the other partners
4.5 escribe your learning needs dealing with the topic/ problem	



Annex 3: City visit program (blueprint)

Welcome

09⁰⁰ Briefing with local organiser/ contact person

Final discussion of the program (e.g. possible chances)

Information about participants with whom will be met during the day (name and their local role)

On-site visit

09³⁰ Information/ introduction about the concerned area (of the LAP) and the cultural heritage

Specialist guided tour (not from the tourist point of view, from the HerO point of view)

Meeting (Participants: Local contact person; City representatives of relevant departments; Managing Authority; Potential members of Local Support Group)

11 $\frac{00}{100}$ Complementing/ more detailed presentation with discussion about

(if possible this can also be done during the guided tour)

Urban, cultural, economic, social and ecologic problems, challenges and potentials concerning the topic of HerO

Actions taken so far; your experiences/good practice

(stress in particular which actions/projects you identify as good-practice and give a more detailed explanation on it: what has been successful; what has been barriers; how have they been overcome)

12⁰⁰ Lunch break

continuation of meeting

13⁰⁰ Discussion/Workshop

Kick-off results "vs" local/network expectations/needs: Do you agree/ questions/ comments (output/results; exchange topics; working structure)

Local Action Plan

Local Support Group

Involvement of Managing Authority

Expected support of Lead Expert

Any other issue of interest of the local partner; saying which information still has to be given

$16^{\underline{00}}$ Debriefing with local organiser/ contact person

Results of the meeting

16³⁰ Departure to airport



Annex 4: 10 key messages for handling the built-cultural heritage in small and medium-sized historic towns for the urban rehabilitation and ecological revitalisation

- 1. Old is a beautiful value: The attractiveness of cities depends on their historical authenticity, esthetical quality and physical appearance. The built-cultural heritage as a common property supports the identification and emotional orientation of the people in their urban environment. The protection and development of this value is a requirement to all of us and an obligation to the next generation.
- 2. The urbanistic aim is to preserve and renovate the existing built-cultural heritage: Preserving rehabilitating and renewing are the main objectives of a careful urban renewal: the rehabilitation of the original is required, not the reproduction as imitation. In the course of the adaptation to the new and modern requirements it is regarded to strengthen the role the built-cultural heritage as lively "epicentre and political and cultural centre of the whole town.
- 3. The public sector plays a key role in the revitalisation of historic town areas: The public sector, responsible for public space and public housing, is the key-actor in the revitalisation process. He encourages with public investments private owners to invest in their property and to remove deformity. He defines the level of quality and is engine of the process. The municipality has the duty to set up priorities for the revitalisation in an integrated master and management plan. Investments concern the administrative, cultural, social, educational as well as the ecological part of the urban environment. Existing potentials (i.e. the redesign of streets and squares as pedestrian-friendly areas as well as of open and park spaces) have to be enhanced as well as important investments in culture, education and tourism done.
- 4. Revitalisation needs the engagement and the active participation of citizens and public private partnerships: To support the dialogue between public and private actors in particular the owners different form of participation play an important role. Participation can strengthen the entire decisional proceedings and the actions for the renewal of the historic centre. Participation allows the decision makers to know about the needs of the citizens and the citizens can appreciate what has been accomplished. Among all the actors to be involved in the participation process one important key-group are children, because they are the future users and "protectors" of the built-cultural heritage.
- 5. Sustainability and high quality are the main efforts in the renewal of the built cultural heritage: Renewing the built cultural heritage is not a matter of codifying a specific state, but about the steering, management and control of the continuous revitalisation process. The renewal should be state-of-the-art in aesthetic, ecological and functional terms. Owners of new buildings should consider a design charter as an assurance against greater mistakes for the environmental architecture. Owners of historic buildings should consider a preservation charter as a protection of built values. Monuments can be classified and listed as a historical monument (preservation order). These measures are implements of maintaining the historic townscape. Both sustainability and high quality have been pursued by using historical materials in renewal operations. This allows the conservation of the true original structures and of the true original imagine.
- **6.** To preserve the cultural identity it demands a mix/ diversity of functions and uses: The mix of functions and living in historic centres represent the main structure of the future European historic town. Without the mix of functions the historic centre becomes a quarter of periphery. The quality of life of the European towns is tied to the "civitas" and not to the "urbs" alone.
- 7. The revitalisation of brownfields should be recognized and used as a resource: As a result of political, economical, demographical and technological development individual areas of the city undergo significant functional and structural changes. In the course of this urban renewal and consolidation exist potentials to compensate existing deficiencies (such as lack of open and green spaces, parking lots, etc.) and to settle complementary uses. The management of this development ought to take place via an integrated master plan, which aims at strengthening the city center.



- 8. The promotion of a sustainable traffic and transportation systems is an important element for the ecological revitalisation: Traffic is an important activity with serious impact on city's economic development by meeting community's need for mobility. But traffic is an important reason for the degradation of the urban environmental, too, due to air pollution, level of noise and vibrations. Towns need a strategy to design and manage transport and traffic under environmental and functional aspects. The overall objectives are to unburden public space from moving traffic or parking cars, to promote an environmental friendly mobility (i.e. use of public transport, bicycles, walking) and to upgrade in urbanistic and functional terms "traffic junctions" as i.e. train and bus stations.
- 9. Revitalisation needs a permanent effort as well as mechanism and financial aid: Studies show, that revitalisation of cities is a commercial program, which promotes commercial development and safes and produces employment. This is the reason, why countries apply own programmes to promote the urban renewal, with which in addition to the programmes of the EU the revitalization of designated areas in towns is encouraged. The development of mechanism and financial aid is a need for the preservation of the heritage.
- 10.Cooperation structures and networks between historic towns are important to exchange experiences and solutions: Despite varying framework conditions and starting situations the towns of Europe are confronted with similar future challenges (differing in scope), sitting all in the same boat to find solutions. Being competitive requires to look beyond one's own nose, to oriented themselves along European developments and cooperate in transnational networks. The cooperation in networks will support the exchange of experience, the joint development of solutions and learning of good practices.



Annex 5: Model for an integrated and implementation-oriented revitalisation process 12 steps of an integrated and implementation-oriented revitalisation process

Preparation phase Securing the participation of the stakeholder and of an comprehensive approach (how)

Planning phase Developing common visions, concepts, actions and preparing their implementation (how)

Implementation phase Implementing revitalisation actions

- Defining the objectives
- Defining the field of actions
- Defining and activating the parties to be involved
- 4. Setting up the organisation, cooperation and communication structure

In this phase the (pre) conditions have to be ensured.

- 5. Analyses of current situation
- 6. De∨elopment of main ∨ision
- Deducting of objectives and strategies
- 8. Formulation of concrete actions and projects

All steps have to contribute to a sound and balanced mixture of functions to have an attractive and competitive historical centre for inhabitants, visitors (tourists) and trades-

- Checking the chances of implementation of each project/ action
- 10.Implementation of actions/ projects
- 11.Monitoring the implementation and success/ effects of the actions/ projects
- 12.E∨aluation of the process

Information and public relation actions!



Explanations of the 12 steps

A. Preparation phase

1. Defining the objectives

The municipality has to define the objective of the revitalisation process, i.e.

- Development of common objectives, concepts, plans and actions;
- Sound and balanced functions in the historic centre, serving the needs of the different users, preventing conflicts and preserving the built-cultural heritage.

3. Defining the thematic field of actions

The main field of actions have to be defined which are addressed by the revitalisation process. These could be e.g. cultural heritage, tourism, local economy, quality of life, traffic, housing, etc. The field of actions will differ from town to town depending on their problems, potentials and objectives.

2. Defining and activating the stakeholders to be involved in the process

People/ organisations that have something at stake or are effected by the field of actions have to be identified and activated to participate in the revitalisation process (local stakeholder) to gain their support or prevent that they impede on what was decided on. Stakeholders who generally should be involved are i.e. politicians, public authorities/ heads of department relevant for the field of actions, media (as communicator), local and informal interest and advocacy groups, multipliers/ local opinion leaders.

4. Setting up the organisation, cooperation and communication structure

To secure the cross-thematic and cross-technical/sectoral approach as the cooperative, communicative and implementation-oriented process an adequate organisation, cooperation and communication structure has to be set up and implemented.

This step links directly the preparation with the planning phase (floating transition).

B. Planning phase

5. Analysis of current situation

The involved actors have to capture, analyse and assess the strength, weakness, opportunities and threats for the relevant area within the field of actions.

7. Development of main vision

The involved actors develop a common vision to which all want to contribute and all actions will be directed to.

6. Deducting of objectives and strategies

From the main vision (short-, mid- and long-term) concrete objectives and strategies for each field of action are deducted, securing a coordination between them.

8. Formulating of concrete actions and projects

From the objectives and strategies concrete (short-, mid- and long-term) actions, projects and programs for each field of action are deducted.

This step functions as a link from the planning to the implementation phase and fades directly to step 9 (floating transition).



C. Implementation phase

9. Checking the chances of implementation of each project/ action

Here the chances of implementing successfully the actions, projects or programs for the integrated revitalisation are examined by checking if all necessary resources (finances, preconditions, responsibilities, time schedule, know-how and personnel, etc.) are available or if projects have to be adapted to the current situation. The result will be fixed in an action plan.

10. Implementing the actions/ projects

The actions, projects and programs are implemented according to the action plan by the involved actors.

11.Monitoring/ controlling the implementation and success/ effects of the actions/ projects

The implementation and effects of the actions, projects and programs (action plan) are monitored to take corrective actions if necessary.

12. Evaluating the process

To improve not only the actions/ projects but also the whole process before "starting the process again", the process will be evaluated and adapted according to the findings, because the integrated revitalisation process is an ongoing cycle.

Starting from the "beginning" again ('continuous improvement process').



"What can/has to be done" and "On what has to be paid attention to" implementing the steps

Step 1 was skipped because it depends highly on the objectives of the local/ regional authority.

Step	What can/has to be done (actions)	On what has to be paid attention to
Preparation phas	е	
2. Defining the thematic field of actions for the revitalisation process	Cross-sectoral brainstorming within the public administration	→ Heads of department have to be in- volved
	Interviews/consultations (brain- storming) with experts to gain professional expertise	→ Be aware that they are specialists for (just) a certain field and often lack the local knowledge
		→ To cover comprehensively the revitalisation you need (real) experts from different fields
		→ Have someone who links and coordi- nates the experts statements (and the ones from the local stakeholders)
	Public meetings (brainstorming) with local stakeholders to gain their local needs and knowledge	→ Secure participation of all relevant groups, in particular the ones that nor- mally have "no voice" (target group ori- ented meetings and PR for the meet- ings)
		→ Secure that people come from or work in the concerned area and have the meet- ing in this area
	Check regional/ national/ EU programs and priorities	→ Are your field of actions congruent with theirs? Try to make them to ease sup- port and funding for your future projects
	Analyse prior field of actions (problems) and their results	→ Are they still and in the future relevant?



Step	What can/has to be done (actions)	On what has to be paid attention to
Preparation phas	e	
	 Defining Deduct the relevant stakeholders and their needs Interviews with experts Look for people/ organisations that have experience within the field of actions and/or are multipliers/ local opinion leaders 	 → Relevant stakeholders are that have something at stake, can influence the implementation or are directly affected by a field of action (municipal departments are stakeholder, too) → Evaluate goal conflicts of the different needs and "decide" which has priority to one another or how to solve them (compromise)
3. Defining and activating the stake-holders who are relevant for the planning and implementation phase	Activating Information events to reach as many as possible and identify "representatives" to work with in the further process Preliminary talks with key stake-holder Target oriented public polls and activating interviews Public relation using typical local media to spread information (i.e. print and electronic media, personal letters) Activate the relevant departments of the municipality Give incentives to relevant stakeholder to participate	 → Outline the objective and the process, the advantage to participate, the "function" of each "group", what is their tasks, what they can influence, what will be done with their input, which field of actions will be tackled, etc. → Secure that the target groups are involved that generally have "no voice"/ do not participate → Think about which target group can be reached by which media and used it accordingly → Explain to the different departments (and all other involved stakeholders) why the cooperative and participative approach is important and why which stakeholders are involved



Step	What can/has to be done (actions)	On what has to be paid attention to
Preparation phas	е	
4. Setting up and implementing the organisation, cooperation and communication structure	 Kick-off information meeting with all involved stakeholders Clarification and determination of decision-making power and co- operation rules (follow legal rules of decision making) Smaller working groups during the process 	→ Outline the organisation, cooperation and communication structure, the objec- tive and the process, the advantage to participate, the tasks of each "group", what will be done with their input, which field of actions will be tackled, etc.
	Regular information exchange/ coordination meeting of all in- volved stakeholders/ working groups	→ Secure a good information and commu- nication flow between the involved stakeholders and to the outside
	Two level structure with (a) working groups with representatives of the target groups and (b) steering group	→ Representatives have to be accepted by the target groups
	Neutral mediator/ organisation to manage the process and being the "helping hand" for organisa- tional issues	→ Secure that the neutral mediator/ or- ganisation is accepted by the involved stakeholders
	Check how other (twinning) cities have organised and implanted the process Public-private forum	
	Which actions are taken, depend highly on the objectives and procedure of the whole process as who will be involved, etc.	



Step	What can/has to be done (actions)	On what has to be paid attention to
Planning phase		
5. Analysis of current situation of the field of	Collect and go over existing plans, studies, analysis, stan- dard indicators, etc.	 → Involve the relevant stakeholder → Check the up-to-dateness and relevance of the plans, studies, etc. (when have they been conducted and by whom)
	Make a SWOT-analysis/ study	 → Analyse public and private demands → Involve the relevant stakeholder → Secure the demand of each study/ analysis and that it is about the defined field of actions (no "data rubbish")
	Check the statements of re- gional/ national/ EU programs in the context of your current situa- tion and field of actions	→ Are they congruent with your results to secure support for the local actions?
	Representative public opinion poll (example: Plzen)	→ Professional judgement of the results of the public opinion, in particular to their mid and long term effects
actions	 Assign expert(s); experts hearing On-site workshop, working group, round table, etc. with stakeholders (informal participation instruments) Interview key stakeholders/ target groups Public media debate Check existing legal instruments 	 → Present all results as neutral as possible (positive and negative ones; playing open cards) → Explain what is going to happen with the results → Make the results understandable to the involved stakeholder (no "expertlanguage") → Have in mind the danger of misunderstandings → The municipal departments have to take seriously the results and regard them in their work → The municipal departments can use the results as justification of practice of their work



Step	What can/has to be done (actions)	On what has to be paid attention to
Planning phase		
6. Development of main vision for the revitalisation	 Future conference s. step 4 (use the cooperation and coordination structure to develop the main vision with the involved stakeholders) PR activities and public exhibition on the vision to make the vision well known, also to not involved stakeholders 	 → Deduct the vision from the results of the analysis of the current situation and that it is congruent with the fields of actions → Assure support for the vision by the politicians → Stakeholder should be able to identify themselves with the vision (recognition factor, image, identification) → Give the opportunity to give feedback on the vision
7. Deducting of objectives and strategies	Public-private working groups s. step 4 (use the cooperation and coordination structure to develop the main vision with the involved stakeholders; use informal participation instruments)	 → Play with open cards → Secure a good information and communication flow between the involved stakeholders/ working groups to identify goal conflicts in an early stage and to look for solutions/ compromises → Assure support for the action plan by the politicians → Set up short, mid and long term objectives and projects and set priorities → Secure the availability of resources for the implementation of the projects (know-how, finances, personal etc.)
8. Formulating of concrete	Elaborate an action plan	→ The action plan ought to contain who is responsible, time schedule, finances, etc.
actions and projects (ac- tion plan)	PR activities and public exhibition on the objectives/ projects/ action plan to make them well known, also to not involved stakeholders (example: exhibition in the pedestrian zone)	 → Secure the awareness of the objectives and action plan within the public and pri- vate stakeholders (also in the future) → Give the opportunity to give feedback on the projects/ action plan to all
	Check if the actions and projects fit into the regional/ national/ EU programs/ policies	→ Are the projects designed in a way that you can make use of regional/ national/ EU programs?



Step	What can/has to be done (actions)	On what has to be paid attention to
Implementation pha	ase	
9. Checking the chances of the implementation of each project/ activity of the action plan	 Setting up an overall steering group Setting up a responsible group and one contact person for each project/ activity of the action plan 	 → The group should include the representatives of the main stakeholder groups (that have something at stake and/or can influence the implementation or are directly affected; max.(!) 10-15 persons) → Clarify the tasks, responsibility and decision-taking power of the group
	 Provide a checklist of generally needed resources for the implementation of a project/ activity Check if the needed resources are available (use a form) 	 → Needed resources are: finances, time, know-how, personal, → Check if project is in line with regional/ national/ EU policies and programs → People/ institutions that benefit more from the activity, should provide more resources → Clarify within the municipal departments their contributions
	 Adapt the project/ activity – and respectively the action plan – to the available resources Communicate the final action plan to the in- and outside 	 → Coordinate the adjustment with the involved stakeholder and overall steering group → Adjust the priority of the project/ activity to the existing resources → Get official approval/ support of the council and involved private stakeholders for the adopted action plan
10.Implementation of actions/ projects	 The overall steering group supervises the implementation of the action plan Enterprises are to be contracted to implement the activities/ projects Provide some public funds to incite private investments 	 → Secure the needed resources (time) → Coordinate the projects of the action plan with other public actions



Step	What can/has to be done (actions)	On what has to be paid attention to
Implementation p	hase	
11.Monitoring the imple- mentation and suc- cess/ effects of the ac- tions/ pro- jects	 Set up indicators to be able to "measure" (indicator system) Collect the data on a regular basis Process and analyse the data concerning the progress and effects of the project (deadlines are kept, needed resources are available, objectives are reached, effects are) Report the data and the results of the analysis (communication) 	 → Be clear and precise about what you want to "measure" → Secure that the indicators are available/can be collected → Set up time schedule for the collection of the data → Clarify who is responsible for the collection, analysis and report of the data; use existing structures/institutions if possible → Communicate the results to the in- and outside
, in the second	Act on the results (take decisions to improve the project/ activity)	 → Clarify who takes the final decision on "needed" actions (i.e. steering group or responsible group of the activity) → Make the monitoring and the decision making – as the whole process – as transparent as possible
12.Evaluation of the process	 Compare the objectives with the achieved results/ effects of the process Check if the used actions and methods for the process have been efficient, effective and thus the correct ones 	→ Communicate the results to the in- and outside
	Develop a concept for the continuation/ endurance of the revitalisation process	→ Discuss the concept with the involved stakeholder (talking about: communica- tion/ organisation/ cooperation structure; objectives; field of actions; project, etc.; adapting them)
	relation) to the involved partners and the identification with the process as	projects have to be communicated (public of the general public to raise their awareness, and actions and gain their support — to avoid ion phase; and for politicians to have a better



Annex 6: Concept for Strengthening the Urban Economy of Historic Towns by Valorising their Specific Assets and Development Potentials

1. Promoting vital, attractive and competitive historic towns

Small and medium-sized historic towns have to be attractive places to live and work, act as engines for the development of their regions and at the same time have to preserve and support the unique built-cultural heritage.

The competitive advantage of the historic town bases on its specific value as important soft location factor and on the capability to stimulate the existing potentials in order to realise products of high quality and added value. Hence, the main task for small and medium-sized historic towns is to provide a balanced functional mix in the town centres to benefit the residents, local businesses and visitors. The sustainable socio-economic revitalisation of historic towns will need to combine the several areas of activity in an integrated way and asks for innovative approaches.

In this context, local authorities can play an important role by identifying the contributions they can provide and the parameters they can influence to support the development of economic activities within their historic town. A dynamic and sustainable economy in a historic town should be developed in a way that the specific conditions of the cultural heritage and the historic urban structures are considered and respected and that there is a balance and even synergy of economic, social, environmental and urbanistic aims.

The existing know-how and experiences with the socio-economic revitalisation show, that despite the diversity of historic towns all over Europe they at the same time face similar challenges. Hence, concepts to ensure the sustainable and balanced economic development of historic towns need to be grounded in a common vision about the life and the function of the town today and tomorrow and an analysis of the those themes and fields of action that are relevant for the individual historic town and offer promising development potential that can be turned into economic opportunities and additional economic activity.

2. Creation of consensus by a common vision "The European Town"

The definition of the common vision for the future development of the historic town, which is to be initiated by the local authorities of the town itself, is very important for the development of a concept for the socio-economic revitalisation. The common vision must provide guidance and criteria for the development of entrepreneurship in historic towns and is the starting point for all further considerations about the themes, fields of action and instruments of the socio-economic revitalisation of the historic town.

The common vision for the future of the vital historic town is defined by the idea of "The European Town" itself. Hence, concepts for the socio-economic revitalisation must transfer the idea of "The European City" to the specific historic town and have to develop solutions for the appropriate mix of functions today and in the future. Questions to be addressed are: Is the town always to be adapted to any type of new offers of retail, services, leisure? Is the functional mix still the same like 100 years ago?

The common vision about the vital historic towns creates consensus about the values of development, builds trust between the politicians, administration, entrepreneurs and residents and forms the basis for the implementation of planning intentions and instruments. The vision needs a long-term discussion and participation process so that every actor agrees with the strategy and makes it a committed foundation.

The common vision for the historic town must reflect about the globalising economy and the impacts that this pose to the economic development of the historic town. A common vision and a coherent strategy based on a broad consensus can support pro-actively own planning objectives instead of only reacting to global monopolistic interests. Negotiations and discussions with investors are more convincing if the different parts of the local administration and the politicians follow the same goals and the same common principles.



Theme	What do we want and what aspects do we need (vision) ?
Atmosphere	Multifunctional, living city, authenticity, distinct profile, architecture, experience-comprehendable scale, clean-safe, social diversity, something to feel attached to – to remember, mental map.
Accommodation & Gastronomy	Appropriate scale, specific architectural concepts, distinct advantage, appropriate & variety (standard) of tourism facilities, individual hotels, typical & traditional bars, restaurants, acceptance by the inhabitants.
Public Spaces	Not exclusive, open to everyone (generations, families, women, handicapped), traffic management, to see & to be seen, safety, usages, design, "public living room", accessibiltiy, visibility, non-commercial furniture.
Historic Buildings	Keeping them in use & open to the public, dealing with potential usage conflicts, limiting advertisments, maintenance.
Quality Retail	Daily needs, quality & variety, appearance, shops & services, municipal policy (tenders), reliable owner-tenant relation, cluster approach.
Cultural Programs	Events bringing pedestrians, customers, to be consistent, combination of gastronomy & event (2x per year), unique concept with different events & respecting the inhabitants, quality instead of quantity, target group oriented quality, the town celebrate itself, meeting point, performances & professional event organisation, providing space for social organisations (+ opportunity to make money), made for local people, creating brand (unique events), synchronisation of big & small formal & informal events.
Cultural & Creative Businesses	Open the handicraft art studios (tiny warehouse), advise to produce local products, theatre costumes as typical new product, high quality.
Housing	Avoiding (over-)gentrification, social mix of inhabitants (by funds for renovation & fixed rents), without public funds ? What instrument ? More capacities & expertise.



3. Identification of themes and new market opportunities for historic towns

New market opportunities and additional economic activity must be generated by using and valorise the specific existing development potentials of the historic town. A complex portfolio of attractive and high quality products and services for the historic town must be developed thus creating positive benefits for the local economy, social inclusion, the urban environment as well as for the urbanistic shape. Relevant themes and field of actions cover the range of atmosphere, accommodation and gastronomy, public spaces, historic buildings, quality retail, cultural programs, cultural and creative businesses as well as housing. It is important to define a common understanding about the relevance and the meaning of each of the themes for the specific historical town e.g. what kind of atmosphere is desirable for the historical town? What should be achieved by creating a certain atmosphere, by what it is characterized and what does it consist of? Considering these questions for all relevant themes and for the specific conditions of a certain historic town will support to identify new market opportunities and will help to pave the way to define appropriate instruments for the stimulation of economic activity.

4. Integrated concept for promoting economic development by using specific economic opportunities of historic towns

4.1 Background and working hypothesis

Economic development is one of the essential components for socio-economic revitalisation of historic towns. It generates activity, wealth, jobs, and income. Urban development has always been built on any sort of economic activities and historical towns are the built witnesses of past and present economies. Economic development depends on entrepreneurial activity in close relation with other components of the urban life (housing, infrastructure, transport, skilled labour, safety) in which local authorities have an important role to play. The concept of enterprises has, however, to be used in its broadest possible way including all forms of enterprises, big, small, private, public, social economy, individual projects, self employment etc. It is therefore natural for municipalities to be interested in the development of enterprises on their territories.

But not all sorts of economic development are beneficial in itself without also having negative impacts on other fields, especially when looking to the specific structures and conditions of historic towns. Thus, for achieving the sustainable and balanced socio-economic revitalisation of historic towns, it is crucial to consider also the negative impacts on social, environmental and urbanistic aspects as well as the conflicts between different uses and functions.

Traditional economic promotion policies often were very much oriented towards one-sided economic perspectives, trying to attract bigger investors or in reacting only to the needs of the bigger local enterprises. From that point of view historical inner-city structures were often considered as barriers to economic development with the result, that historical structures and buildings often were removed or considerably reshaped for fitting to the demands of modern businesses.

However, considering that attracting big investors is becoming increasingly difficult and that for historic towns small-scale economic activities are more suitable, economic promotion policy has to be redirected and targeted towards micro and small businesses.

Moreover, the specific economic value of historical urban structures is actually more and more perceived as important soft location factor as well as development potential for new economic activities. The renovation in itself can create economic activity as well as employment and qualification possibilities, historical buildings and quarters can be used as prestigious locations for businesses, the historic atmosphere as well as traditional cultural activities and techniques are considered as favourable environment for new creative and cultural activities.

Thus, integrated urban development strategies and concepts are needed combining new small-scale business promotion actions with cultural, urbanistic and heritage preservation measures.



4.2 Valorising specific development potentials of historic towns

Especially historic towns possess manifold and interesting development potentials that can be used as opportunities for creating new or additional economic activities. Although the heritage of towns constitutes an extremely valuable and rich base for socio-economic development, strategies to develop these assets of historic towns have mostly not led to a full valorisation of existing opportunities presented by historical and cultural goods yet. The territory is very divers and offers not only the built and material heritage (like architecture, artistic works, nature or landscapes) but also immaterial elements (like typical economic activities, traditions, agricultural products and food, festivals, expositions etc.). Both are forming the specific identity of the town.

Hence, towns need to develop a complex product based on their cultural heritage which requires operations for creating integrated cultural systems that represent complex products (goods and services) and that have specific territorial characteristics, are rich in added value and that integrate the cultural sector as a real industry. Therefore the cultural offers and services have to be enlarged and targeted to different types of publics and the entrepreneurial capacities of people who are active in the cultural and arts sector have to be improved. Integrated systems of enterprises from different productive sectors and branches have to be supported and it has to be illustrated how cultural goods and human activities can become a real resource and local capital in terms of historic identity and real economic benefit.

Moreover, to use the heritage for boosting tourism has to be placed on European and international tourist markets. In this respect the competitive advantage of historic towns results from the capacity of each territory to mobilise development potentials in order to realise products of high quality and added value.

In the perspective of the two fold process of globalisation and localisation, cultural goods and heritage are an important resource. One important step to position a town on international reference markets is to reach a local qualified specialisation. Globalisation imposes on local systems to develop growth fields, and even mature economic sectors like agriculture and food industry or handicraft can be related to innovative systems, like the cultural sector.

This requires organising existing resources and also improving them. Important aspects to be considered encompass:

- Define in a process of specialisation and internal and external communication those local elements that are specific to the town and that a revitalisation process can build on and that present a unique and integrated valorisation of territorial excellences.
- Organise and promote a territorial concentration of installations, buildings and sites.
- Develop and promote folklore, handicraft, arts, cultural activities, festivals, markets, fairs and stimulate additional local productivity related to the valorisation and use of goods and local activities. These are additional economic activities related to urban cultural heritage, e.g. tourist services, events, education, communication, services to the people, typical artworks and handicraft.
- Re-create traditional productions of the handicraft, food and agricultural sector and stimulate arts and handicraft enterprises and high-quality products.
- Ensure qualification and training of local people and entrepreneurs in the relevant economic activities thus improving the human resources with a good professional qualification.
- Adapt the offer of cultural services, of infrastructures, of welcome services and the whole territorial services for connecting all activities directly or indirectly with the activities of valorisation.
- Develop projects from the ground and their realisation by partnerships on the local level. Therefore, real cooperation and participation is extremely important;
- An important general condition to be improved is accessibility and proximity in terms of national and regional transport infrastructure and in relation to urban infrastructures.

Baseline Study: Annex



Furthermore, and from a more urbanistic and urban planning perspective it is important to:

- Place new uses of protected goods, buildings and sites in the heart of urban planning processes by realising programs that at the same time restore and maintain the architectural built-heritage.
- Adapt old buildings to new uses by reaching a balance between the requirements of modern life and the historical character.
- Apply methods for economic revitalisation: valorise architectural heritage for the largest possible
 public and to transform it to an element of identity, source of creativity and enterprise. The actors
 should be as broad as possible including the public sector, local groups, cultural associations, citizens, mentors etc.
- Implement strategies that integrate promotion, development and management of cultural markets combined with policies for education and sensitisation for the values of heritage.

Concepts for the socio-economic revitalisation also have to consider the weaknesses that historical towns often have to struggle with. These are: deficits in infrastructure especially in transport or communication, insufficient development of service offers for marketing the local products, a lack of real and certified quality brands, insufficient diffusion of a systematic enterprise culture and entrepreneurial spirit as well as of an internationalisation process of the enterprises, deficits in the qualification and service orientation of the local people as a necessary precondition to be able to offer high quality tourist products, insufficient flexibility and coherence of urban and territorial planning methods that are not always adapted to the requirements of territorial valorisation.

There is a need to stimulate the growth of economic and productive activities on the local level that generate positive effects for tourist markets and for the whole cultural industry. This requires the transformation and modernisation of infrastructures as well as of the production and organisation structures. Local actors have to change and constitute the steering class of the whole process.

4.3 Local authorities have an important role to play in stimulating economic opportunities

The local authorities can play an important role in identifying these potentials and in assisting the local economic actors in turning them into development opportunities. This specifically concerns the identification of the economic and social potentials as well as the provision of targeted support instruments for businesses, people, property owners that help them in their own entrepreneurial activities, employment and social integration. There are different types of economic development instruments ranging from financial support, assistance and counselling services, information and promotion actions, regulation instruments, qualification and training measures. The central idea is that only the comprehensive mix of support instruments realised in a broad partnership of local authorities and private actors (e.g. chambers of commerce, enterprise associations and entrepreneurs), civil society organisations, qualification and training institutions or scientific institutes can ensure to develop new economic opportunities

4.4 Valorising economic opportunities through cultural tourism

One important approach for the socio-economic revitalisation of historic towns is the promotion of cultural tourism. Historic towns should develop a strategic experiential positioning that comprises all key areas such as cultural heritage, regional products, retail, accommodation, gastronomy, services etc. It is important to foster creativity and synergies and to attract inward investment of new businesses.

Based on their studies, Salzburg Research recommends a portfolio of cultural tourism offers that covers the following aspects:

Revitalisation of built cultural heritage

Well-preserved built cultural heritage of course is a major asset of historic town and in particular with respect to cultural tourism. Investments in this asset will often require finding new uses of historic buildings that allow for return of investment (e.g. higher prices of office spaces than for new



building). If carried out properly there is a strong economic case for regenerating historic buildings not only in relation to the actual buildings but also to the wider area and the community. This is due to the fact that such buildings have multiple layers of value comprising historic character, architectural distinctiveness, local identity, prestige etc.

"Slow-town" approach

Historic towns should aim at being "slow" gentle places that emphasise quality of life and social specialities that allow for avoiding the "sameness" that has afflicted so many urban centres. This is also a counter strategy to the large cultural cities that market themselves as vibrant places of cultural production and consumption.

Connecting with wider region and natural surrounding

For some, particularly smaller historic towns it will be important to emphasise their regional embedded ness. This is important with respect to visitors who prefer to stay in the countryside (e.g. biking, hiking, golfing, wellness etc.) but will also take the opportunity to visit the town. The intention to combine these activities will often be an important factor in the decision to visit the region. For over-crowded historic towns developing attractive cultural and other leisure places in the surrounding may also help in achieving a better distribution of tourists and additional income.

· Cultural routes and joint marketing of historic towns

Cultural routes can attract tourism to a region and important nodes such as historic towns. They can also link up the towns with interesting places in the surrounding.

• Creative cultural programmes

Creative cultural programmes cater for people's growing thirst for self-development that is one of the most important drivers if the interest in creative tourism. Such programmes can comprise courses in restoration work, music, cooking/culinary culture, handcrafts workshops with local producers etc. Creative cultural programmes do not require much investment, but must relate to important local and regional cultural themes thus allowing for using creative competences and skills of local people

Fostering creative businesses

Availability of creative, highly skilled people is a pre-condition for a competitive and innovative region, city or town. Talented people must receive support in developing local creative businesses.

Cultural guarter strategy

A medium-sized historic town should consider developing a cultural quarter. This requires pooling, supporting and stimulating synergies between a variety of cultural, creative, shopping and leisure resources. Ideally the cultural quarter strategy is used to revitalise an area of the town and aim at creating a quarter and street life that is attractive also for cultural and creative tourists.

· Labelled products inspired by regional cultural heritage

Ideally those products are inspired by the regional cultural heritage (e.g. shapes, colours, materials etc. of historic ceramics, glassware, dresses etc.) For products that are informed by such influences a label may be established and marketed.

Retail development and marketing

A historic town will benefit from developing a clear-cut retail development and marketing strategy. Such a strategy should foster quality retailers and shops or regional producers. To become a "good place to shop" the town will also try to limit the number of typical souvenir shops etc. that have no relationship to the town.

· Quality accommodation and gastronomy

Historic towns should also foster the development of hotels that have a unique style and charm in buildings with historic character. Regarding the gastronomy it is important to emphasise the creative reinterpretation of the regional cuisine by a gastronomy that is focused on quality and hospitality.



Key events that reinforce longer-term strategic development

Key events such as festivals should highlight and reflect aspects that are distinctive for the town and the region. They should also be linked up with and reinforce longer-term activities. Because they can act as additional engines to create momentum, a wider group of stakeholders and sponsors should be involved. Festivals that are thematically focussed and build on a critical mass of related regional activity are more likely to be widely acclaimed by the media than events that have no tangible basis in the region.

Supportive ICT and online media

Historic towns will also gain competitive advantage from employing ICT and online media in ways that enhance the visibility, attractiveness and experiential value of the town. E.g. with respect to mediating a distinct brand image of the town, an online portal with carefully chosen visuals and messages will be of prime importance as well as information kiosks and electronic tour guides.



Annex 7: Resolutions and Declaration about the development of historic urban areas

1) Resolution 98 (2000) on historic towns in Europe

from the Congress of Local and Regional Authorities of Europe

The Congress, bearing in mind the proposal of the Chamber of Local Authorities,

- 1. Affirms that historic towns and cities throughout Europe are the context within which much of the world's most significant cultural heritage is experienced and enjoyed; that they tell the story of Europe's social, economic and physical evolution; and are home to some of the finest examples of architectural expression through the ages;
- 2. Considers that historic towns are invariably at the heart of the cultural life of their region, attracting millions of visitors and making a significant national and European economic contribution;
- 3. Notes that, whilst historic towns are currently facing unprecedented challenges at the beginning of the third millennium, they have, however, a unique record of adapting to change and offer a model for all towns striving to secure a sustainable future;
- 4. Adds that, whilst most towns in Europe have managed to retain their historic core, there are others where local authorities do not always have sufficient resources or expertise to safeguard their heritage;
- 5. Considers that one of the main challenges affecting such communities is the achievement of a balance between historic preservation and economic development;
- 6. Believes however that the protection of the legacy of the past is an investment for the future and that it should be recognised that conservation policies can promote economic growth, help reduce unemployment and promote social cohesion, through the reflection of community pride and continuity;
- 7. Considers that it is important that local authorities are able to benefit financially from increased resources brought about by tourism;
- 8. Recalls the series of European symposia, organised by the earlier Standing Conference which highlighted, at the time, the main questions affecting local authorities in Europe in dealing with their historic heritage (see Appendix 1):
- 9. Believing that there is a case for reviving such symposia, particularly given the geographical expansion of the Council of Europe and that much of the expertise arising from such symposia would be of value to new member countries;
- 10. Welcoming the current Council of Europe campaign on "Europe: a common heritage", in which local authorities play a significant role, both as members of the national committees organising the campaign and as a vehicle for some of the pilot projects designated to illustrate the themes of the campaign;
- 11. Welcomes, in this context, the establishment of a European Association of Historic Towns and Regions by the CLRAE, both as a contribution to the campaign and as a valid mechanism in its own right for furthering the cause of historic towns in Europe;
- 12. Wishes to recall, in this respect, the aims, principles and objectives of the association, which appear as Appendix 2 to this resolution;
- 13. Asks local authorities in Europe to adopt a sustainable approach to the future management of historic towns and in particular to:

Environment and urban planning

- 14. Integrate conservation policy into all other sectoral policies affecting the urbanenvironment, for example, for infrastructure, transport management, environmental protection, accepting that conservation policies can only be effective if they form part of comprehensive urban management;
- 15. Recognise the economic, social and cultural importance of their historic heritage and archaeology and, accordingly, allocate sufficient resources to their protection and enhancement;
- 16. Ensure that legislation on the protection of monuments and sites should apply, without exception, to all public institutions and to major economic and commercial enterprises and interests;
- 17. Accept the need for an integrated approach to land use and transportation planning, recognising the crucial role of good quality public transport in ensuring both accessibility and improvement to what otherwise would have been a dull or monotonous environment;



- 18. Accept the survival of the historic heritage depends upon it being given worthwhile contemporary use that can restore and maintain the fabric as well as add vitality to the experience of the historic centre, for example, retailing;
- 19. Give preference to the re-use of the existing built environment including rehabilitation of "brown field" sites and existing properties rather than the construction of new housing estates, particularly on the outskirts of towns and give priority to the creation of attractive urban environments without leading to intrusion into the countryside;
- 20. Support the need to promote high quality modern architecture and urban design that reflects the contribution of the twenty-first century to the quality of historic towns.

Economic

- 21. Create a mix of functions in historic communities, with the provision particularly of retailing, housing, small-scale commercial uses and street activities, events and festivals in order to maintain and secure the vitality and viability of historic centres;
- 22.Recognise the importance of developing complementary economic strategies that reflect the importance of the cultural heritage as a positive contribution to both economic well being and quality of life;
- 23. Promote tourism as an important economic activity which can bring much needed investment but which needs to be managed to ensure that economic benefits are not secured at the cost of environmental deterioration:
- 24. Explore the importance of the emerging "knowledge" economy as an important provider of sustainable economic activity in areas of high quality of life, such as historic towns.

Social

- 25.Bear in mind that economic development and policies for the protection of the historic heritage should be accompanied by complementary social measures planning for living communities including social housing and the development of policies relating to the safety and security of town centres;
- 26. Ensure the participation of the population in all decisions having a major impact on the cultural and historic heritage, recognising that community involvement in democratic decisions affecting historic towns is a major factor in securing sustainability and social inclusion;
- 27.Recognise the importance of maintaining and enhancing local identity as a key factor in developing social cohesiveness and civic pride.

Finance, resources and partnership

- 28.In relation to finance, accept that financial resources are required not just for rehabilitation of the heritage, but also for its maintenance and management; equally, resources are required for the improvement of whole areas around buildings and not just the buildings themselves;
- 29. Develop enlightened, clear and firm urban planning and management by the local authority to create a favourable context for conservation in order to use to maximum advantage available financial resources and attract additional resources from the private sector;
- 30. Seek to use the following fiscal and financial mechanisms:
 - taxation on owners who wilfully let their historic properties deteriorate;
 - architectural assistance bureaux, provided by local authorities for owners and shopkeepers wishing to restore their properties;
 - revolving funds, low interest loans, fiscal incentives for owners and tenants to rehabilitate property, partnership schemes between national and municipal administrations and residents;
 - possibilities of purchase of historic buildings at low cost, provided they are subsequently improved;
 - low VAT ratings and favourable fiscal conditions in relation to succession.
- 31.Develop mechanisms for co-operation between public and private sectors, through discussions in advance of development and joint ventures aimed at attracting private sector funding;
- 32. Agree to participate in partnership projects with other historic towns to secure funding and to



facilitate skill exchanges to share expertise and good practice.

Promotion and publicity

- 33. Believe that improved information, publicity and policies for public relations have a fundamental role to play in successful restoration schemes;
- 34. Accept that information and publicity should be, from the beginning, an integral part of conservation and urban regeneration programmes, with its own budget and a personnel responsible for providing information to and from residents, building contractors, investors, etc., about such programmes;
- 35. Accept equally that the marketing and promotion of exemplary projects, the improvement of the image of a region or town as a stimulus to investment and the belief in architectural preservation as a selling point should be integral elements in all major improvement programmes;
- 36.Recognise that mechanisms for improving the flow of information can include the use of exhibitions, audio-visual material and the Internet; small-scale workshops with residents, high profile media events; high quality publications; emblems and logos; and, particularly, the encouragement of the involvement of children in well-publicised restoration schemes.
- 37. Encourage the establishment where they do not yet exist of national associations of historic towns in respective countries;
- 38. Encourage the membership of the European Association of Historic Towns and Regions by national associations of historic towns, where they exist;
- 39.Ask local authorities to play their full part in the current campaign of the Council of Europe, "Europe: a Common heritage" and in its follow-up;

40.Asks the CLRAE to:-

- 41.support the work and objectives of the European Association of Historic Towns and, to this end, asks the relevant specialised committee to examine the most appropriate way of so doing;
- 42.consider the organisation of a future symposium on historic towns on a theme, date and place to be proposed by the relevant specialised CLRAE commission, in consultation with the Bureau of the Association of Historic Towns and Regions;
- 43.play its full part in any follow-up to the current campaign of the Council of Europe "Europe: a common heritage";
- 44.encourage the strengthening of existing partnerships between historic towns and the establishment of new partnerships.
- 45.encourage the exchange of information between historic towns through the establishment of respective web sites.



2) Declaration for an Integrated Revitalisation of Small and Medium Sized Historic Towns from the INTERREG IIIB Hist.Urban project

Importance of and challenges to small and medium-sized historic towns

Our cities are the economic, cultural and social drivers for a dynamic and sustainable Europe. They constitute an integral part of European history, identity and regional diversity. Small and medium-sized historic towns with their outstanding built cultural heritage strongly shape our urban landscapes and form the backbone for a balanced and polycentric settlement structure – the main territorial strengths of Europe. However, our historic towns face manifold challenges like accelerating globalisation, structural, social and demographic changes as well as environmental problems. They have to find the right balance between restoring and preserving their unique cultural heritage and enabling future-proof urban development. Supporting our historic towns to maintain and to strengthen their attractiveness and competitiveness is a crucial prerequisite to guarantee Europe's future competitiveness, sustainability and identity, and highly contributes to the Lisbon and Gothenburg goals.

Within the two transnational cooperation projects **Hist.Urban and ADHOC**, 32 partners from twelve Central and South East European countries have formed a strong partnership to develop and implement innovative and future-oriented approaches to build up lively, attractive and socially balanced historic towns. Despite different economic, social, geographic, cultural and institutional contexts, all partners share the will to apply integrated revitalisation strategies and instruments, which address not only urbanistic (physical) but also social, ecological and economic issues, combining the urban development with the promotion of the built cultural heritage as a development asset and factor for local and European identity.

With this declaration we lay down our common convictions and call all responsible actors on local, regional, national and European level to support the integrated revitalisation of historic towns.

We are committed to apply integrated revitalisation strategies on a local level

Integrated revitalisation emphasises the development of vital town centres attractive to live, work, invest and spend time in for all actors, population groups and generations.

With our activities we will guarantee and promote an attractive and balanced mix of functions and a healthy living environment. Therefore we will

- valorise and make best use of the potentials of the cultural heritage for tourism, cultural, creative, economic and recreational activities.
- strengthen inner-city retail and services to maintain the position of our historic centres as development poles providing specific functions for the entire city and the surrounding region. This has to go along with the restriction of out-of-town developments harming inner city functions.
- · foster the local identity of our town centres as 'lieu of identification' and
- maintain or increase the population and ensure a balanced social structure.

Integrated revitalisation combines the protection of our built cultural heritage with the requirements of our changing society and economy.

We are committed to find a sound balance between the divergent demands on future-proof uses and interests of preservation. Thus we will

- give sustainable and future-oriented functions to our historic buildings and urban spaces,
- carefully adapt, renew and improve the physical shape and ecological performance of our built heritage to changing economic, social, ecological and demographic situations without harming the heritage character and the unique identity of our cities.
- motivate all public and private actors for this demanding task and put continuous effort into raising awareness of the outstanding value and potentials of our built cultural heritage for the entire city and region.



Integrated revitalisation based on a continuous, process-oriented and integrated development approach.

In order to develop an interesting mix of functions, to balance divergent interests, to mobilise the resources of all stakeholders and to achieve a sustainable design and revitalisation of our towns, we will apply instruments and methods for an integrated urban revitalisation containing the following key elements:

- an inclusive spatial perspective focusing on the entire city-region, with special attention to the historic centre;
- a comprehensive and holistic view, taking into account all dimensions of urban life;
- cross-sectoral governance for teamwork between different departments and agencies;
- a communicative and participative process activating and involving all relevant stakeholders;
- a strategic and conceptual framework going from a common vision to concrete projects, based on a thorough analysis of the current situation;
- a continuous improvement process and implementation-oriented approach delivering visible results;
- monitoring and evaluation of the revitalisation process and results.

We need the support of all political levels in our effort for integrated revitalisation

Revitalisation needs a permanent effort and the integration into local and national development strategies and policies. Therefore we call on regional, national and European decision makers to fully support us in our activities for the sustainable development of lively and attractive historic towns. In this perspective we very much welcome the **Territorial Agenda of the EU and the Leipzig Charta for sustainable European cites**. In our efforts for an integrated urban revitalisation we contribute to the implementation of both political framework documents.

We now expect the Member States and the European Institutions to constantly work on putting the guidelines and principles into real political and practical action. This means:

- cross-sectoral cooperation and cross-thematic thinking should become a working principle for all government levels involved to design integrated policies and programmes;
- all political levels have to consider urban and territorial issues in their policies as well as the importance of small and medium-sized towns for polycentric settlement structures;
- policies have to recognise the value of the built cultural heritage as an important asset for regional and urban development and identity, and design specific support programs;
- integrated urban development also has to be anchored as a major element with sufficient financial means within European Cohesion Policy beyond 2013;
- all development policies and programs should give priority to integrated local approaches
- policy frameworks have to be flexible, taking into account territorial differences for supporting local initiatives instead of adjusting local strategies to community or national programs;
- higher political levels have to recognise the competences of and legitimacy for municipalities to launch targeted and problem-specific efforts on the local level and thus directly involve municipalities in the formulation of policies and in the management of support programmes;
- effects of funding and legislation on urban development have to be constantly monitored;
- national and transnational cooperation, networking and capacity-building have to be strengthened for comparing, sharing and disseminating experiences, knowledge and good practices and improving performances in integrated urban development.

All government levels have to work hand in hand and develop, in close cooperation with cities, the conditions that will allow us to pursue an integrated urban revitalisation of our historic towns.



3) The Riga Charter on Authenticity and Historical Reconstruction in Relationship to Cultural Heritage

We, the delegations of Estonia, Latvia, Lithuania, Belarus and Ukraine, together with colleagues from ICCROM, Canada, the United States of America and the United Kingdom, assembled here in Riga, Latvia, from 23rd to 24th October, 2000, for the Regional Conference on *Authenticity and Historical Reconstruction in Relationship to Cultural Heritage,* initiated by ICCROM, at the invitation of the Latvian National Commission for UNESCO and the State Inspection for Heritage Protection of Latvia, in co-operation with the World Heritage Committee, and the Cultural Capital Foundation of Latvia,

recognising

that the body of international opinion as stated in the Venice Charter (1964) and other ICOMOS doctrinal texts including the Burra Charter (1979), the Florence Charter (1981), the Declaration of Dresden (1982), the Lausanne Charter (1990) and the Nara Document (1994), as well as, the UNESCO Convention Concerning the Protection of the World Cultural and Natural Heritage (1972) and the UNESCO Nairobi Recommendation (1976) establish a presumption against reconstruction of the cultural heritage²,

excepting circumstances where reconstruction is necessary for the survival of the place; where a 'place' is incomplete through damage or alteration; where it recovers the cultural significance of a 'place'; or in response to tragic loss through disasters whether of natural or human origin, and

providing always that reconstruction can be carried out without conjecture or compromising existing *in situ* remains, and that any reconstruction is legible, reversible, and the least necessary for the conservation and presentation of the site,

noting that particularly in countries which have recently regained their independence, issues of reconstruction and authenticity have become of particular concern, because of the large number of proposals now being planned and realised,

agree that

- 1. the value of cultural heritage is as evidence, tangible or intangible, of past human activity, and that intervention of any kind, even for safeguarding, inevitably affects that evidential quality, and so should be kept to the minimum necessary,
- 2. the maintenance and repair of cultural heritage should be the primary focus of current conservation work, recognising that each historical period has its own particular style³ which does not replicate previously used formal vocabulary and means of expression,
- 3. the purpose of conservation⁴ (and/or reconstruction) is to maintain and reveal the significance of the cultural heritage,
- authenticity is a measure of the degree to which the attributes of cultural heritage (including form and design, materials and substance, use and function, traditions and techniques, location and setting, and spirit and feeling, and other factors) credibly and accurately bear witness to their significance,

believe that

_

5. replication of cultural heritage is in general a misrepresentation of evidence of the past, and that each architectural work should reflect the time of its own creation, in the belief that sympathetic new buildings can maintain the environmental context,

¹ Reconstruction: evocation, interpretation, restoration or replication of a previous form

² Cultural heritage: monuments, groups of buildings and sites and landscapes of cultural value as defined in Article 1 of the UNESCO World Heritage Convention

Style can be precisely identified by its morphological, aesthetic, economic and social aspects

⁴ Conservation: all efforts designed to understand cultural heritage, know its history and meaning, ensure its material safeguard, and as required, its presentation, restoration and enhancement

Baseline Study: Annex



but that

6. in exceptional circumstances, reconstruction of cultural heritage, lost through disaster, whether of natural or human origin, may be acceptable,

when the monument concerned has outstanding artistic, symbolic or environmental (whether urban or rural) significance for regional history and cultures;

provided that

appropriate survey and historical documentation is available (including iconographic, archival or material evidence);

the reconstruction does not falsify the overall urban or landscape context; and existing significant historic fabric will not be damaged; and

providing always that the need for reconstruction has been established through full and open consultations among national and local authorities and the community concerned

and urge

7. all concerned governments and administrations to integrate this document and those which give it context into national and local policies and practices, and all concerned academic institutions to include it in their training programmes.