Spotted Napoli pilot

Organisation: Comune di Napoli

closing requisite selection for NAPOLI via Diocleziano 330, Napoli July 5th 2022



Co-financed by the Connecting Europe Facility of the European Union

The contents of this publication are the sole responsibility of SPOTTED consortium and do not necessarily reflect the opinion of the European Union





March, 2nd

www.cef-spotted.eu

Identification of requirements

Activities and deliverables

List of stakeholders Dedicated workshops Reporting Wrap up



Co-financed by the Connecting Europe Facility of the European Union





stakeholders identification

Institutions & local government levels Environmental protection agencies Citizens, Local groups/national organizations Academic departments, climate labs, linked projects

Main topic on landscape values preservation (academic and institutions) Main topic environmental compromission (citizens, local groups) Main topic maintenance and monitoring of **green capital***

*using european terminology as stressed in Milano workshops



Co-financed by the Connecting Europe Facility of the European Union

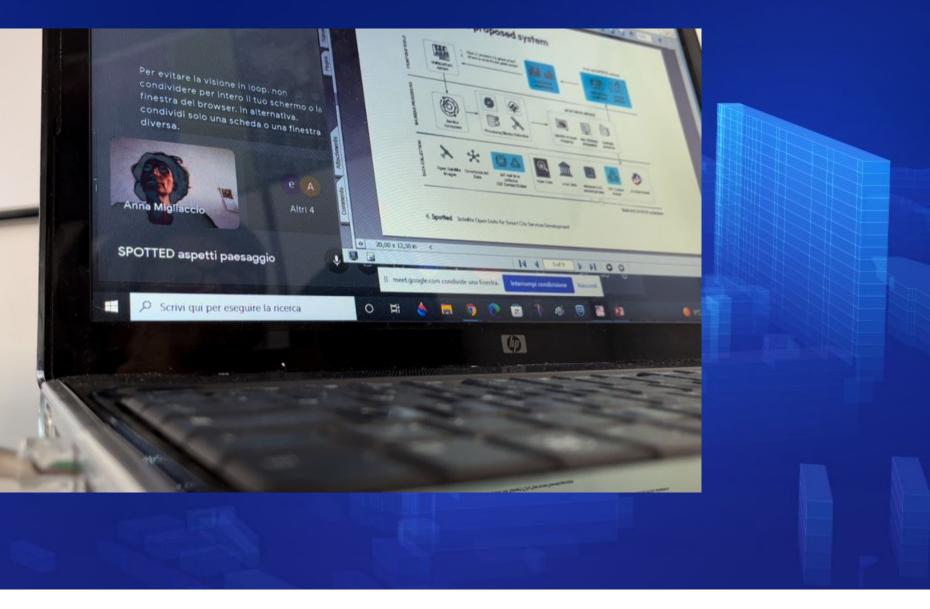


1. stakeholders workshops Institutions & local government levels

Heritage & landscape Preservation Agency (Soprintendenza BAP) Comune di Napoli, landscape transformations authorization process

Main topic landscape values preservation

a new protection plan released emerging specific requests: how to: **Detect features** Monitor soil loss outline green capital morphology





Co-financed by the Connecting Europe Facility of the European Union



Institutions & local government levels

Comune di Napoli, landscape transformations authorization process Heritage & landscape Preservation Agency (Soprint<u>endenza BAP)</u>

Main topic landscape values preservation

a new protection plan released. Requests: how to:

detect features (tuff ridges, woodland quality, monumental trees, residual agriculture restoration) Spot technical compromissions (forgotten antennas, other plants) Monitor soil loss trends&places – access temporal past data fisiognomic identification of green areas, morphology of terrain and plants, height of trees – a morphologic classification to assess landscape features Detect pioneering green on brown areas







2. stakeholders workshops Institutions & local government levels

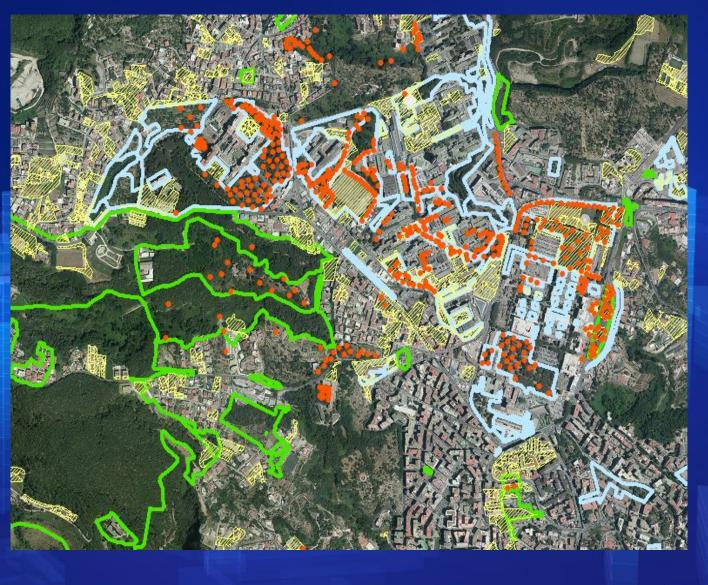
Heritage & landscape Preservation Agency (Soprintendenza BAP) Comune di Napoli, environmental monitoring and controls

Main topic Permeability, hydrological balance, environmental assessment

Guidelines for environmental assessment Requests, how to: Monitor soil permeability, retrieve historic data Soil sealing processes and soil loss



Co-financed by the Connecting Europe Facility of the European Union





3. stakeholders workshops Citizens, Local groups

Comitato Civico Frullone S.Rocco e dintorni Parco delle colline di napoli

Context: hills around the city, residual agriculture, Woodland, waterways

Fruition, social use

how to: Spot waste and compromissions Control hydrogeological risk Monitor green health and safe fruition Invest in education and social activities



Co-financed by the Connecting Europe Facility of the European Union





4. stakeholders workshops Citizens, Local groups

Zappa social

Main topic: Fruition, social use

how to: Spot waste and compromissions detect and re-use neglected areas Invest in education and social activities



Co-financed by the Connecting Europe Facility of the European Union





Citizens, Local groups

Zappa social

Main topic: Fruition, social use

The context: Urban fringes, unauthorized and incoherent settlements, shortage of urban services

Identify neglected areas, assess (amatorial) agricultural potential, re use Retrace historical tracks, plan and prepare for site fruition Invest in environmental education, waste management and social activities





Co-financed by the Connecting Europe Facility of the European Union The contents of this publication are the sole responsibility of SPOTTED consortium and do not necessarily reflect the opinion of the European Union

ts, shortage of urban services ral potential, re use



5. stakeholders workshops Academic labs, linked projects

Climate LAB, Clarity, Knowing

Main topic: Climate adaptation measures interactions between impacts and risks of climate change, mitigation pathways and adaptation strategies.

how to: Assess green capital consistency and usability Cross-monitoring damage due to drought and floods Data for modeling Climate adaptation







Co-financed by the Connecting Europe Facility of the European Union

The contents of this publication are the sole responsibility of SPOTTED consortium and do not necessarily reflect the opinion of the European Union

Schools for Collective





5/22



CONTACT

Integrated Climate Adaptation Service Tools fo

Improving Resilience Measure Efficiency

CO-SYSTEM OF CLOUD BASED CLIMATE SERVICES TO CALCULATE AND PRESENT THE EXPECTED EFFECTS OF CC-INDUCED AND SK. VULNERABILITY AND IMPACT FUNCTIONS

I showcase CLARITY climate services in different climatic, regional, infrastructure and hazard contexts in Italy, Sweden, Austria a nning and implementation of urban infrastructure development projects.



6. stakeholders workshops Re-plantation strategy 2022 - 2025

Citta Metropolitana, Comune di Napoli

Main topic: Trees planting strategy - value 5.536.606 eu Site selection Progress monitoring Feed data to Climate adaptation strategies Social accounting and social equity (statistics indicators, demography, real estate)





Co-financed by the Connecting Europe Facility of the European Union





Re-plantation strategy 2022 - 2025 Citta Metropolitana, Comune di Napoli

The city lacks a Green Plan and modern Guidelines to implement it Trees census is obsolete

How to: Upgrade present information, create a monitoring dashboard Implement a data driven site-selection and species selection for tree planting

Monitor and account to citizens on tree planting and tree substitution activities, to achieve equal territorial distribution

produce DATA to be used in modeling Climate adaptation strategies



Co-financed by the Connecting Europe Facility of the European Union





7. stakeholders workshops local government levels

Comune di Napoli and Città Metropolitana Maintenance issues Strategie di adattamento – spazi urbani

Main topic: Maintenance Compromissions

how to: detect features Spot waste and compromissions manage human resources Invest in education activities



Co-financed by the Connecting Europe Facility of the European Union The contents of this publication are the sole responsibility of SPOTTED consortium and do not necessarily reflect the opinion of the European Union





prof. Alfonso Nunziata unzione Strumentale P.C.T.O., I.T.G. Della Porta-Porzio alfonso.nunziata@itgdellaporta-porzio.edu.it



arch. Mauro Forte Tutor Aziendale, Comune di Napoli mauro.forte@comune.napoli.it



arch. Francesca Pignataro responsabile SIT sistema Informativo Territoriale Comune di Napoli francesca pignafar@Comune napoli if



arch. Giuliana Langella Servizi Attività Tecniche, Terza Municipalità Comune di Napoli giuliana.langela@comune.napoll.it



arch. Ludovica Bucci de Santis Servizi Attività Tecniche, Nona Municipalità Comune di Napoli attiliare langelia@comune.napoli if



Maintenance issues
Main topic:
Maintenance
Compromissions

Comune di Napoli and Città Metropolitana

how to: detect features – mapping soil /pavement in detail for climate adaptation strategies assess flowerbed height and composition to provide operational teams work Detect tempestively drought problems Detect waste and monitoring waste re-presentation timeframe, for optimal management of human resources Implement new data & technologies for educational involvement of surveyors



Co-financed by the Connecting Europe Facility of the European Union

local government levels



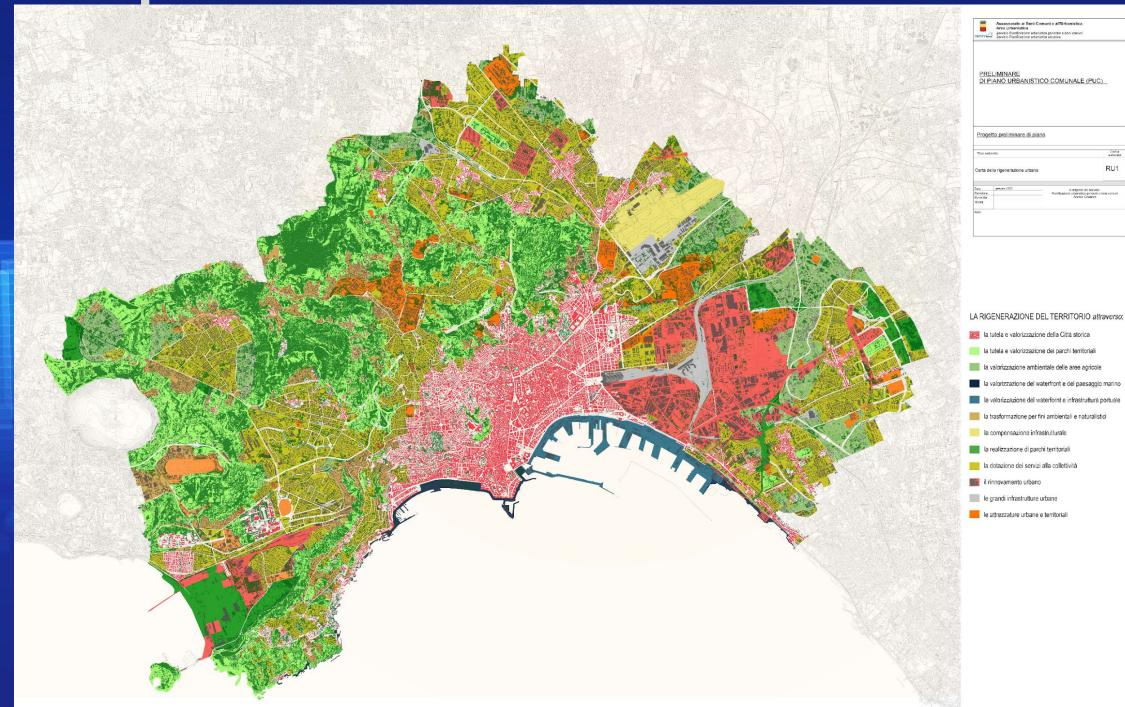


8. stakeholders workshops Local institutions, citizen participation Regione Campania, Comune di Napoli

Main topics: Urban planning Urban regeneration Landscape preservation

PUC Urban plan drivers:

Produce new soil Connect natural residual areas drive to a safe & sustainable city Equity in distribution of resources






Co-financed by the Connecting Europe Facility of the European Union



9. stakeholders workshops **Development agencies** Invitalia

Land reclamation Urban planning Development program Landscape design*



*The International contest winner:

Nature, agriculture, thermal wellness mix in this site: the NATURAL PARK builds an ecological network that links the coast to the hills, the PRODUCTIVE WOOD restorates cultivation of ancient botanic autoctonous species, the URBAN PARK mixes settlements and facilities . Circular clearings exaltate industrial archeological monuments and thermal landmarks

Site selection, reclamation & renaturalization monitoring



Co-financed by the Connecting Europe Facility of the European Union



Research strategy Comune di Napoli Focus group

areas: Urban planning Environmental monitoring Protected areas authorization processes Green in urban area implementation Facilities and social equity Maintenance resources



external

Heritage and environmental protection and planning agency Bagnoli Coroglio development agency Parco delle Colline management **DIARC** academic institutions



The contents of this publication are the sole responsibility of SPOTTED consortium and do not necessarily reflect the opinion of the European Union

Local groups PLANNING Focus group

Citizen involvement experiences

Web page



Research strategy assessment

Technology assessment

- How can we use the context broker facility?
- we could make use of Napoli ESRI portal infrastructure to publish maps
- Do we need site-specific technical meetings?

Data repository

must we produce a data assessment, and specific metadata? do we need to acquire detailed satellite data to implement some requisite?



Co-financed by the Connecting Europe Facility of the European Union

The contents of this publication are the sole responsibility of SPOTTED consortium and do not necessarily reflect the opinion of the European Union

Context broker

metadata

ESRI



Research strategy analysis, **indexes**

Technical issues

We must define some deliverables:

Update of landuse coverage Soil loss map NDVI map data, other indexes Elements for Soil capabilities assesment STRESS MAPS after extreme climate events Raster, vector? Next steps

Roles



Co-financed by the Connecting Europe Facility of the European Union

The contents of this publication are the sole responsibility of SPOTTED consortium and do not necessarily reflect the opinion of the European Union



NDVI

classification Temporal series



close up on requisites from workshop and meetings held in NAPOLI

outcomes from SPOTTED are seen as a relevant support in the Administration community

specific elements to be detected and mapped:

Ancient tracks Residual agricultural activities Antennas, small forgotten industrial plants Natural monuments (trees, tuff cliffs) green morphology Microfloods events Small parcels in the city center

support to management issues Measure, assess plants health, optimal site selection

Planning and safety DATA and INFO to connect with climate change strategies & hydrogeological risk



The contents of this publication are the sole responsibility of SPOTTED consortium and do not necessarily reflect the opinion of the European Union

MONITOR classification asset management MAP detect Filtering algorithm Temporal series



chiusura requisiti emersi dai workshop/meeting di NAPOLI

- i possibili risultati di SPOTTED sono visti come un significativo supporto alle attività dell'Amministrazione
- individuazione di elementi da riconoscere e mappare: antichi percorsi
- residui di attività agricola storica da recuperare
- Antenne comunicazioni, elementi ex-industriali dispersi sul territorio
- monumenti naturali (alberature, pareti rocciose, incisioni acque)
- assetto morfologico del capitale naturale
- rilevazione microallagamenti a valle di eventi meteorici estremi mappatura dei giardini 'nascosti' nel tessuto urbano storico

supporto alla manutenzione

- ogni tipo di misurazione areale, rilevazione dello stato di salute del verde selezione di potenziali aree di riforestazione e ricapitalizzazione naturale
- pianificazione e gestione della sicurezza
- DATI e INFORMAZIONE da connettere alle strategie di adattamento al cambiamento climatico, alla lotta al rischio idrogeologico e alla pianificazione del territorio

e allineamento requisiti tra città pilota



The contents of this publication are the sole responsibility of SPOTTED consortium and do not necessarily reflect the opinion of the European Union

MONITOR classification asset management detect Filtering algorithm Temporal series



Comune di Napoli

sara.scapicchio@comune.napoli.it eliana.sommella@comune.napoli.it erika.fricchione@comune.napoli.it francesca.pignataro@comune.napoli.it



Co-financed by the Connecting Europe Facility of the European Union



